

Snowdonia National Park Authority Eryri Local Development Plan Annual Monitoring Report October 2023



SNOWDONIA NATIONAL PARK AUTHORITY



ERYRI LOCAL DEVELOPMENT PLAN ANNUAL MONITORING REPORT

for the period 1st April 2022 to 31st of March 2023

October 2023

Contents

1	INTRODUCTION	3
2	THE DEVELOPMENT STRATEGY	10
3	PROTECTING, ENHANCING AND MANAGING THE NATURAL ENVIRO	NMEN
		16
4	PROTECTING AND ENHANCING THE CULTURAL HERITAGE	37
5	PROMOTING HEALTHY AND SUSTAINABLE COMMUNITIES	54
6	SUPPORTING A SUSTAINABLE RURAL ECONOMY	92
7	PROMOTING ACCESSIBILITY AND INCLUSION	111
API	PENDIX 1: Sustainability Appraisal Monitoring Framework	117
API	PENDIX 2: SUPPLEMENTARY PLANNING GUIDANCE PROGRESS	145
API	PENDIX 3: PROGRESS ON ALLOCATED HOUSING SITES	146
API	PENDIX 4: HOUSING TRAJECTORY	148
API	PENDIX 5: Council Tax data per Community Council	151

1 INTRODUCTION

- 1.1 The revised Eryri Local Development Plan 2016-2031 (LDP) was adopted on the 6th of February 2019. Monitoring the Eryri LDP is a continuous process and does not end once plan is adopted. The Annual Monitoring Report aims to demonstrate the extent to which the Eryri LDP strategy is being achieved, whether the policies are working or not or where there is a policy 'void'. Flexibility within the LDP system allows adjustments and revisions to be made to policies, making the plan relevant and responsive to change. Such adjustments, if required, can be made in a formal review of the LDP.
- 1.2 This is the fourth Annual Monitoring Report (AMR), since the adoption of the revised Eryri LDP and it covers the period April 2022 to the end of March 2023. The AMR is submitted to the Welsh Government by the 31st of October each year.
- 1.3 The Eryri LDP has an adopted monitoring framework in place to inform findings in the AMR. This report has been set out to follow a similar structure to the Eryri LDP written statement document and uses the same chapter headings. Each section identifies the relevant LDP objectives, and any key contextual issues arising during the monitoring period. Case studies have also been included at the end of each chapter (where relevant) to provide examples of how policies have been taken into consideration in determining planning applications. The monitoring framework also includes reference to other organisations and other plans and strategies that may have a proactive influence on the implementation of policies.

Indicators, Targets and Trigger levels

- 1.4 Indicators, targets and trigger levels have been identified to assess the performance of policies and objectives. External influences which are outside the control of the Authority are also identified. The triggers included in the monitoring regime will give an early indication on the performance of the Plan and possibly how wide ranging a Plan review may need to be.
- 1.5 When trigger points are activated, investigation is required to understand why policies and proposals are not being implemented as intended and determine what action will be necessary. The following actions have been included for each indicator in the AMR to provide clarity on the steps to be taken.

Continue Monitoring: Development plan policies are being implemented effectively.

Training Required: Development plan policies are not being implemented as intended and officer or Member training is required.

Supplementary Planning Guidance Required: Development plan policies are not being implemented as intended and further guidance is required, potentially preparing additional SPG.

Further Investigation/Research Required: Development plan policies are not being implemented as intended and further research and/or investigation is required.

Policy Review Required: Development plan policies are not being implemented and are failing to deliver; a review of the specific policy may be required.

Plan Review: Development plan policies are not being implemented and the plan's strategy is not being delivered, triggering a formal review in advance of the statutory 4-year review.

Sustainability Appraisal Monitoring

- 1.6 The Finalised Strategic Environmental Assessment and Sustainability Appraisal (2019), undertaken as part of the Eryri Local Development Plan Review, provides an outline monitoring framework and advice for monitoring the significant effects of implementing the LDP. This is used to;
 - Determine the performance of the plan and its contribution to objectives and targets
 - Identify the performance of mitigation measures
 - Fill data gaps identified earlier in the SA process
 - Identify undesirable sustainability effects
 - Confirm whether sustainability predictions were accurate
- 1.7 Welsh Government's Development Plans Manual (2020) requires monitoring frameworks to focus on the 'significant environmental effects' of implementing a Local Development Plan, with the key purpose of identifying unforeseen adverse effects and, if necessary, to identify and take appropriate remedial action. The LDP regulations require Local Planning Authorities to produce Annual Monitoring Reports which allows for the SA monitoring framework to be integrated to the plan monitoring. The collation of monitoring data provides an opportunity to update baseline information and will provide a useful source of baseline information to inform plan review and subsequent plan revisions or replacements.
- 1.8 In terms of reviewing a Local Development Plan, Welsh Government's Development Plans Manual (2020) notes that the starting point is to update the baseline situation.
- 1.9 An analysis has been undertaken on how the Plan is contributing to the Sustainability Appraisal. This is included as Appendix 1. It is considered that no substantial issues of concern have arisen during the monitoring period to materially change the Sustainability Appraisal.

KEY FINDINGS AND EXECUTIVE SUMMARY

1.10 The annual monitoring reports of recent years highlighted the need to amend the Eryri Local Development Plan and a Review Report was prepared and adopted in early 2023.. This monitoring report complements the conclusions of the previous annual monitoring reports and the review report. Although there have been no significant developments permitted which undermine the existing Plan's Spatial Development Strategy or its strategic policies, the need to amend the LDP and its Strategy has become evident. Significant changes have occurred in the planning policy context, particularly at a national level with the publication of Future Wales and updated editions of Planning Policy Wales (PPW). As stated in the review report, the LDP amendments will need to reflect the emphasis within these documents on the principles of placemaking and sustainable development, including the National Sustainable Placemaking Outcomes. The environmental, social and economic impacts of the coronavirus have had far reaching consequences and raise significant issues for future policy making in Ervri. The pandemic has highlighted the importance of health and well-being, access to services, economic resilience, digital connectivity and the value of the natural environment. We've seen a renewed value placed on the provision of local services, local food, and local quality green space as well as the need for sustainable, low carbon developments and infrastructure to respond to the climate and nature emergencies. The LDP amendments will need to ensure that people are able to live locally and that communities become more sustainable and resilient into the future.

The main headlines from the annual monitoring framework are that:

- There have been no significant developments permitted which undermine the statutory purposes of the National Park
- All planning applications received since adopting the revised Eryri LDP (2016-2031) have been determined in accordance with the Spatial Development Strategy
- The Eryri LDP policies have been effective in determining land use planning applications and in defending appeals.
- Housing Permissions and Completions have been below the average annual housing requirement target over four consecutive years. There may be several local and wider national reasons for the low numbers. The housing market in the National Park is localised in nature, relying on small local builders and self-build projects on small sites. There are no regional house builders active in the market and therefore there is very limited speculative building of open market and affordable housing. The decrease may in part be due to the difficult borrowing environment for developers, small builders, and self-build projects along with recent increases in construction costs
- The Housing Trajectory shows an annual shortfall against the Annual Anticipated Housing Requirement (AAR) during 2021/22 with this years' completions 29 units below what was anticipated (51 AAR vs 22 actual completions). The number of dwellings that have been completed annually have been consistently below the (AAR) of 51 dwellings per annum since 2016-17. There is a shortfall of -42% for cumulative required build rate from

the start of the plan period, 2016-17, up to 31st March 2022. The plan is falling significantly short of what is intended.

- The number of affordable housing units granted planning permission per annum is below 21 units for 4 consecutive years. A policy review is required as affordable housing is not being delivered. The increasing pressures on the local housing market exacerbated by Covid 19 and the resulting impact on the sustainability of local communities suggests that future LDP policies may need to focus on achieving accessible local market housing and affordable housing.
- The AMR housing numbers over the first 4 years of monitoring (and further) demonstrates that in the current economic climate, the low number of private sector housing devlopment is not delivering affordable housing within the National Park and that affordable housing delivery is heavily dependent on Housing Associations. No private allocations are coming forward for development, and therefore do not provide a contribution of affordable housing. There are no large private sector allocations, windfall sites or exceptions sites coming forward, meaning the required % contribution of affordable housing from such sites is not being
- The 2018 based household projections for the National Park were published in May 2021. These projections estimate that between 2018 and 2028 the population of the Park will decrease by 1.92%. During the same period the households in Snowdonia is projected to increase by 40 units (0.3%), a very modest increase within a 10 year period. A falling population and slower new household formation rates suggests that a lower overall housing requirement figure may be more suitable when amending the LDP. A lower housing requirement figure would also reflect past completions and the current housing development industry's ability to deliver within the National Park.
- All planning applications granted for housing since adopting the LDP have been determined in accordance with Strategic Policy C: Spatial Development Strategy and therefore complied with the main spatial strategy outlined in the Plan. Due to the relatively small scale of new development and therefore low number of housing units within the National Park, unanticipated development on a windfall site or a large site completed within one year can result in exceeding the % target for a given settlement tier for that particular year and can have a profound impact on the % target (see MF 25)
- The designation of the Snowdonia Enterprise Zone on sites in Trawsfynydd and Llanbedr has the potential to create new sustainable employment opportunities. The sites have been formally allocated in the adopted Eryri LDP 2016-2031, through a Welsh Government Enterprise Zone Designation, and an Indicative Focus Area at Llanbedr. A criteria-based policy has also been adopted to deal with developments on the sites, and development will also need to conform to other relevant policies within the ELDP 2016-2031. The only application received within the Eryri Enterprise Zone this year was for a certificate of legality (proposed use) to lower the height of the two current reactor buildings on the Trawsfynydd site. No other application for development was received in the Trawsfynydd or Llanbedr Enterprise Zone during the period of the AMR.
- There have been no applications received for Hydro schemes in the previous three years of monitoring compared with 35 applications received between 2018/2019. It is assumed that this is due to the changes in Tariff payments.

- 3356m² new employment floor space has been permitted during 2022/2023 within the National Park.
- Permission was given to 22 applications, in relation to tourism, during this annual monitoring period. These included developments such as;
- Applications for the development of Alternative Holiday Accommodation, mainly pods
- Change of land use and conversion of agricultural buildings for self-catering holiday accommodation
- ➤ Improving facilities such as children's play equipment, installing a floating pontoon, and demolishing a site facilities block and erecting a new site facilities building.
 - Between 2022 and 2023, 1 application was approved to improve community facilities which was to demolish the existing stone toilet block and install adventure playground equipment for children at Capel Curig Community Centre.
 - There has been no or little development of significance to impact on other policies in the Plan.

GENERAL CONTEXT

Planning applications 2022 - 2023

- 1.11 Snowdonia National Park Authority determined 308 planning applications during 2022-23, including Discharge of Condition applications, non-material amendments, and Listed Building Consents. The number of planning applications received has been lower in the last two years. However, in line with previous years, approvals have continued to be high at 83%.
- 1.12 Following the adoption of the ELDP (2016-2031) in February 2019, the Authority has been monitoring all the planning decisions made by the type of development proposed in the National Park. The following table gives a clearer picture of the type of development that has been determined during 2022-23, and it shows a similar pattern to those of previous years.

Type of Development	Number	Percentage
Advertisements and Signs	7	3.0%
Agriculture & Fisheries	11	4.6%
Parking Areas	3	1.3%
Chalets	1	0.4%
Community Services	2	0.8%
Education	2	0.8%
Forestry	1	0.4%
Holiday Accommodation - Conversion	9	3.8%
Holiday Parks	3	1.3%
Food to go	1	0.4%
Development for Householders	122	51.5%
Industry and Business	5	2.1%
Minor Development - Other Buildings	9	3.8%
Pubs and Bars	1	0.4%
Entertainment and Leisure	5	2.1%
Renewable - Hydro	0	0.0%
Renewable - Other	3	1.3%
Renewable - Solar	8	3.4%
Housing	19	8.0%
Restaurants and Cafe	6	2.5%
Retail	2	0.8%
Static Caravans	2	0.8%
Touring and Camping Caravans	2	0.8%
Transport	2	0.8%
Utilities and Infrastructure	11	4.6%

Use of Eryri Local Development Plan Policies

- 1.13 There are 46 policies within the adopted LDP 2016-2031. 40 policies have been taken into consideration in determining planning applications during 2022-23. 6 of the policies have not been used within the monitoring period. The policies that have not been used are the following;
 - Strategic Policy Ch: Social and Physical Infrastructure in New Developments
 - Strategic Policy E (2): Large Scale Minerals Development
 - Strategic Policy E (3): Removal of Slate Waste and Building Stone Quarries
 - Strategic Policy F: Waste
 - Development Policy 11: Affordable Housing on Exception Sites
 - Development Policy 13: Gypsy and Traveller Sites
 - Development Policy 27: Snowdonia Enterprise Zone

Appeals

1.14 Of the nine appeals during 2022-2023, seven were dismissed, one was upheld and another was granted planning consent with conditions. These granted appeals included applications for holiday accommodation, cancellation of agreement 106 and change of use to a dwelling house.

Decisions in accordance with Eryri LDP policies

Between 2022 and 2023, two planning decisions (% of all applications) were permitted contrary to an officer's recommendation of refusal. It was an application for listed building permission to convert stables into a dwelling house.

Annual meeting with agents and planners

No meetings were held with agents and planners during 2022-23.

2 THE DEVELOPMENT STRATEGY

Aim of Strategy:

2.1 How we are meeting the plan's primary aim, strategic objectives and growth strategy?

Context

National Park purposes and duty

- 2.2 The National Park purposes and duty provide an important strategic focus for the LDP, as they help define the scale and location of future development in the area. These are:
 - To conserve and enhance the natural beauty, wildlife and cultural heritage of the area.
 - Promoting opportunities for the understanding and enjoyment of the special qualities of the area by the public.

In addition, the National Park has a duty to:

- Seek to foster the social and economic wellbeing of the local communities within the Park area.
- 2.3 The National Park purposes and socio-economic duty, supported by the Sandford principle¹ and the Silkin test² set a clear statutory framework for development planning within the National Park. These purposes and duty provide an important strategic focus for the Plan and help to define the scope of future development in the area.

Sustainable Development

2.4 Sustainable development is the second key focus of the plan. National Park purposes and duty provide a 'special context' for sustainability. The Well Being of Future Generations Act (2015) concerns the embedding of the principle of sustainable development into all of the work carried out by public bodies and places a requirement on all public bodies to set out how they will progress the 7 well-being goals set out in the Act. The relationship between the revised Eryri LDP and the Well Being Goals were outlined during plan preparation stage and the revised LDP positively complements the well-being goals.

¹ If it appears that there is an irreconcilable conflict between the statutory purposes, greater weight will be attached to the purpose of conserving and enhancing the natural beauty, wildlife, and cultural heritage of the National Park.

² The Silkin test for major development asks 'is the development absolutely necessary in the national interest and is there no possible alternative solution, source or supply?'

Scale of Development

2.5 The relationship between the scale of development and its location is important when considering the impact on the landscape. In comparison with other larger planning authority areas, the scale of development proposed in the Eryri Local Development Plan is modest. The scale and location of development is considered important when assessing the impact of development on the National Park landscape. Given the sensitive environment of the Park and the scale of local communities, larger development could have significant effects on the character of the landscape and the integrity of the Park environment. National policy is clear in that major development should not take place in National Parks except in exceptional circumstances. This is set out in Strategic Policy B: Major Development. No planning applications have been approved since adoption contrary to Strategic Policy B: Major Development.

Spatial Development Strategy

2.6 Snowdonia's population is small and geographically dispersed and the scale of proposed new development is relatively small to serve the existing population. The Spatial Development Strategy seeks to maintain the viability and vibrancy of local communities in a sustainable way appropriate to the National Park. The level of development needs to be proportionate to the size and population of individual settlements and their capacity to accommodate further development. The aim of Strategic Policy C (SP:C) is to direct development of all types to the most appropriate location. SP:C allows for the development of new housing, employment and the provision of services and facilities within settlements according to their designation within the settlement hierarchy, with the overall aim of making communities more self-sustaining. Bala and Dolgellau are the local service centres where most housing and employment related development will take place. Service Settlements are considered to have the ability to supplement the services provided by the Local Service Centres. However due to environmental and landscape constraints in the Local Service Centres and in Service Settlement, this limits their capacity to accommodate new development. Some of this capacity has therefore been diverted towards the Secondary Settlements which are the larger villages. The strategy recognises that small scale housing, employment and other development in Secondary Settlements, Smaller Settlements and sometimes in the open countryside is sustainable where appropriate opportunities arise. All planning applications received since adopting the revised Eryri LDP (2016-2031) have been determined in accordance with Strategic Policy C: Spatial Development Strategy and therefore in compliance with the main spatial strategy outlined in the Plan. Further detail regarding the distribution of housing consents and completions between settlement tiers is included in Chapter 7: Promoting Healthy and Sustainable Communities.

Considerations to inform amendments to the Eryri LDP

Future Wales: The National Plan 2040

2.7 Future Wales: The National Plan 2040 (the National Development Framework) was published in February 2021. Future Wales, which sets the direction for development in Wales between 2020 and 2040 is a development plan with a strategy for addressing key national priorities through the planning system, including sustaining and developing a vibrant economy, achieving decarbonisation and climate-resilience, developing strong ecosystems and improving the health and well-being of our communities. Future Wales is a spatial plan, which means it sets a direction for where we should be investing in infrastructure and development for the greater good of Wales and its people. It sets the challenge of delivering these improvements to public, private and third sectors. It makes clear the importance of planning new infrastructure and development in such a way they are complementary rather than competing priorities, ensuring opportunities are maximised and multiple benefits are achieved. It will be important for future revisions of the Eryri

Local Development Plan to be in conformity with Future Wales: The National Plan 2040. Further consideration is given to the priorities set out in Future Wales in the relevant chapters of the AMR.

Planning Policy Wales updates

2.8 Since the Eryri LDP was adopted Planning Policy Wales (PPW) has been updated to promote the concept of placemaking within the planning system and sets out the National Sustainable Placemaking Outcomes. Revisions have been made to align with Future Wales and to take into account the socio-economic duty and the impacts of the Covid-19 pandemic. It also reflects policy changes to housing land supply, affordable housing-led sites, development quality standards, local energy planning, transport and active travel.

Designated Landscapes: Valued and Resilient

- 2.9 This document outlines key priority areas for the Designated Landscapes of Wales. It calls on the designated landscapes managing bodies to deliver on the Nature Recovery Plan, the decarbonisation agenda, and Cymraeg 2050. Its 10 cross-cutting themes aim to improve resilience and realise the full value of Wales' landscapes:
 - Landscapes for everyone
 - Exemplars of the sustainable management of natural resources
 - Halting the loss of biodiversity
 - Green energy and decarbonisation
 - Realising the economic potential of landscape
 - Growing tourism and outdoor recreation
 - Thriving Welsh language
 - All landscapes matter
 - Delivering through collaboration
 - Innovation in resourcing

Cynllun Eryri 2020

- 2.10 Cynllun Eryri, the National Park Management Plan adopted in 2020 is the overarching strategic document for the National Park, co-ordinating and integrating other plans, strategies and actions. It indicates how National Park purposes and the associated duty will be delivered through sustainable development. Cynllun Eryri is not just a plan for the National Park Authority; it is for all those people and organisations that have influence over the future of the National Park. Cynllun Eryri sits alongside the Eryri Local Development Plan (LDP). The plans have a shared vision and the LDP seeks to deliver the spatial elements of Cynllun Eryri.
- 2.11 Cynllun Eryri contains a series of outcomes.

Environmental outcomes:

- A1. Sustainable Tourism principles are achieved.
- A2. Biodiversity is being maintained and enhanced, whilst the resillience of ecosystems is increased.
- A3. We are prepared for the impacts of climate change and are reducing our carbon footprint.
- A4. Snowdonia is at the forefront internationally in successfully tackling invasive species, pests and diseases that impact on native species.
- A5. Communities, businesses and visitors play an active role in caring for the National Park's

landscapes, habitats, wildlife and cultural heritage.

- A6. Snowdonia is a leading example in Wales of how to care for and champion cultural heritage and the historic environment.
- A7. Our Special Qualities are well protected.

Health and Wellbeing outcomes:

- B1. The National Park is having a positive impact on well-being.
- B2. Residents and visitors can access a variety of routes in the National Park aimed to improve physical and mental health.
- B3. Our Special Qualities are widely recognised and understood.
- B4. Sustainable options for transport and parking are achieved.
- B5. Our visitor facilities are high quality and landscape sensitive.

Community and Economy outcomes:

- C1. The language, culture and heritage of Snowdonia is being celebrated, supported and strengthened.
- C2. Jobs and opportunities encourage people to remain in the area.
- C3. Innovative solutions relating to affordable housing to buy and rent in the area are being implemented
- C4. Local communities are supported to thrive in all aspects of well-being

Exit from the European Union

- 2.12 Although the true impact of Britain's exit from the European Union is still unclear, Brexit is likely to have a significant impact on food, farming, fishing and environment sectors. These sectors are important to the National Park rural economy and the viability of our local communities and are vital to support the sustainability of the Welsh language.
- 2.13 Exit from the European Unio also resulted in an increase in visitors deciding to stay in the UK putting huge pressure on the National Park area and highlighting the need for a better balance in the visitor economy. The visitor economy has an important contribution to make to the economy and communities of Eryri this contribution needs to be balanced and sustainable in order to protect our communities, our environment, language and culture for future generations.

Coronavirus pandemic

- 2.14 It's also important to understand the implications of the coronavirus pandemic on the National Park area. The economy came to a standstill with non-essential shops and businesses having to close overnight. Following the relaxation of restrictions after the first lockdown, the National Park saw an increase in visitor numbers above previous years, as more decide to take their holidays within the UK. This resulted in significant pressures on visitor management and the environment. This led to an increase in traffic and parking along with the occurrence of wild camping and camper vans/motor homes parking up on side of the roads / car parks overnight.
- 2.15 Overnight, we saw a substantial increase in home-working, which triggered an increased demand for properties from outside the local area from those who wish to have a more balanced life when working from home resulting in potential conflict with local residents about the availability of properties. The demand for second home and holiday accommodation has also pushed prices up with more permanent resident dwellings being used as holiday accommodation thus reducing the available stock for local communities.

Building Better Places The Planning System Delivering Resilient and Brighter Futures (July 2020)

- 2.16 This document sets out the Welsh Government's planning policy priorities to assist in taking action in the recovery period after the Covid-19 pandemic crisis. The document highlights the policy priorities and actions which should be used in the environmental, social, cultural and economic recovery of Wales.
- 2.17 The pandemic crisis has highlighted the need for good quality places for people to live, work and relax in. We have also seen the importance of local services and infrastructure with people spending more time locally. The document also highlights that whilst there is undoubtedly a need for economic recovery, which the planning system should facilitate, this should not be at the expense of quality, both in terms of health and well-being and in response to the climate and nature emergencies. The following policy priorities for post pandemic recovery will need to be taken into account when amending the Eryri LDP:
 - Staying local: creating neighbourhoods
 - Active travel: exercise and rediscovered transport methods
 - Revitalising our town centres
 - Digital places the lockdown lifeline
 - Changing working practices: our future need for employment land
 - · Reawakening Wales' tourism and cultural sectors
 - · Green infrastructure, health and well-being and ecological resilience
 - Improving air quality and soundscapes for better health and well-being

Conclusion

- 2.18 Although there have been no significant developments permitted which undermine the existing Plan's Spatial Development Strategy or its strategic policies, the need to amend the LDP and its Strategy has become evident. The number of dwellings that have been completed annually have been consistently below the Annual Anticipated Housing Requirement of 51 dwellings and therefore falling short of the LDP growth strategy. A falling population and slower new household formation rates suggests that a lower overall housing requirement figure may be more suitable when amending the LDP.
- 2.19 Since the Plan was adopted in 2019, things have changed significantly and the need to amend the LDP has become apparent. Significant changes have occurred in the planning policy context, particularly at a national level with the publication of Future Wales and updated editions of Planning Policy Wales (PPW). The LDP will need to be amended to reflect the emphasis within these documents on the principles of placemaking and sustainable development, including the National Sustainable Placemaking Outcomes.
- 2.20 .An amendmentof the LDP will be an opportunity to reconsider planning policy priorities to assist in the recovery after the Covid-19 pandemic crisis. The environmental, social and economic impacts of the pandemic have had far reaching consequences and raise significant issues for future policy making in Eryri. The pandemic has highlighted the importance of health and well-being, access to services, economic resilience, digital connectivity and the value of the natural environment. We've seen a renewed value placed on the provision of local services, local food, and local quality green

- space. It is important to ensure that local people are able to live locally and that communities become more sustainable and resilient into the future.
- 2.21 The LPA must also meet other duties and responsibilities, including those relating to the environment and climate change. Sustainable, low carbon developments and infrastructure are needed to respond to the climate and nature emergencies. A visitor economy that maintains and respects the environment and protects local communities, language, culture and heritage also needs to be emphasised.

3 PROTECTING, ENHANCING AND MANAGING THE NATURAL ENVIRONMENT

This section delivers a response to the following objectives:

Ensure that all development is undertaken in a way that respects designated nature conservation sites and ensures that the variety and abundance of wildlife habitats and protected species are conserved and enhanced.

Manage the effects of climate change through mitigation and adaptation including reductions in greenhouse gas emissions, reduce energy consumption and acceptable development planning with regard to flood risk.

Encourage, where appropriate the use of the National Park's natural resources for small scale renewable energy power generating schemes to meet local needs without harm to the 'Special Qualities' of the area.

Conserve and enhance the National Park's natural resources including the quality of its geodiversity, water, soil and air.

Protect and enhance the natural beauty of the National Park's landscape and geodiversity.

Promote waste minimisation and ensure the provision of sustainable, integrated waste management and recycling facilities in accordance with the Regional Waste Plan.

Landscape Character, Capacity and Sensitivity

3.1 The Authority is committed to promoting the protection, management and planning of Snowdonia's landscape. Its Supplementary Planning Guidance on the Landscapes of Eryri identifies 25 distinctive Landscape Character. Following on from this work is the joint Landscape Sensitivity and Capacity Study which aims to provide developers and agents with information on the impact development may have on the landscapes of Snowdonia and how to avoid, mitigate or compensate any adverse impacts.

Dark Skies Reserve

- 3.2 In November 2015, the Snowdonia National Park was awarded the status of Dark Sky Reserve. A Dark Skies Reserve designation is a prestigious award given by the International Dark Sky Association (IDA) to those discrete areas that have proven that the quality of their night sky is outstanding and have demonstrated that real efforts are being made to reduce obtrusive light pollution.
- 3.3 The Authority has to submit a report to the IDA annually, which serves to show that the Reserve continues to meet the minimum program requirements, sustains partnerships, outreach and

- interpretive efforts and makes adequate progress towards at least 90% compliance with Lighting Management Plans. This report can be viewed on the International Dark Sky Reserves website.
- 3.4 During October 2016, the Supplementary Planning Guidance on Obtrusive Lighting (Light Pollution) was published. Whilst the whole of the National Park is designated a Dark Skies Reserve, there are a number of core areas, shown on the Proposals Map, where new lighting will be more strictly controlled and must be compliant with the requirements of the "Snowdonia Dark Sky Reserve External Lighting Masterplan" produced by Lighting Consultancy And Design Services Ltd. The adopted Local Development Plan (2016-2031) addresses the Dark Sky status within the Plan, and the "core areas" are identified on the proposals map.
- 3.5 Between 2016 and 2017, there were several meetings and discussions between the ENPA, Community Councils and specific Organisations to try and maintain and implement the Dark Sky Reserve through various projects that raise awareness and seek protection. One of these projects was Gwynedd Street Light, whereas in March 2017, it has managed to reduce over 50% of Gwynedd's streetlights, thereby securing further protection for the Dark Sky Reserve. During Summer 2017 Highways and Gwynedd Council submitted a funding bid for another major investment, a three-year project to dim the remaining 7,500 street lights in Gwynedd.
- 3.6 Since 2017, there has been an emphasis on working in the community to support local people to take ownership of light pollution in their areas. Events and advice on dark sky friendly lighting have been well received with many communities requesting further events and support to ensure they are protecting the darkness where they live. This is important to the Reserve as it means the areas that fall outside the reserve will become darker and hopefully create a darker reserve. In 2019, the Park entered into a partnership with the three AONB's of Ynys Môn, Clwydian Range and Dee Valley, and Pen Llŷn to help protect night skies over a larger area of North Wales, impacting positively on wildlife, habitat, residents and tourists on a much larger scale. The project, known as 'Prosiect Nôs' is working across north Wales to educate and support communities to protect their dark skies and all the benefits they bring. Since 2019 they have engaged with nearly 10,000 people at wide ranging events in the area.
- 3.7 As part of the 'Prosiect Nôs', a guidance document was prepared which was called 'Good lighting Business and community guidance'. The document was prepared for the Clwydian Range and Dee Valley AONB by Light 4 Cundall, supported by a working group of officers from the AONB and Prosiect Nôs North Wales Dark Sky Partnership (which includes Snowdonia National Park officers). The document seeks to provide information to businesses, organisations, communities and individuals about how they can create an environment that supports dark skies, and to become dark sky friendly. It is possible that this guidance could be adopted as an SPG for the National Park
- 3.8 In 2021, the National Park finished a project with Plas y Brenin, the National Outdoor Centre in Capel Curig, who welcomed the dark skies project to work on improving their lighting. The site is now an excellent demonstration of how dark sky lighting should be done. It is better for the health of local residents, people visiting the centre and for the nocturnal habitat for a multitude of wildlife. The centre has also saved nearly two tons of carbon a year by changing its light and will see thousands in energy savings over time.

Climate Change

- 3.9 In 2019 Welsh Government declared a climate emergency. PPW sets out an ambitious and comprehensive policy framework for planning authorities to address the causes and effects of climate change.
- 3.10 PPW policy areas in this regard include;
 - Sustainable transport hierarchy should be used to reduce the need to travel, prevent car
 dependent developments in unsuitable locations, and support the delivery of schemes located,
 designed and supported by infrastructure which prioritises access and movement by active
 and sustainable transport.
 - The importance of Ultra Low Emission Vehicles (ULEVs) which includes electric vehicles, in the decarbonisation of transport.
 - A requirement for local planning authorities to establish targets for renewable energy generation in development plans, as well as to identify spatial areas where renewable energy developments will be permitted.
 - Severely restricting the extraction of new fossil fuels.
 - Ensuring biodiversity enhancement (a net benefit for biodiversity), ecosystem resilience and green infrastructure as part of advocating nature-based solutions.
 - Taking forward measures to embed the principles of a circular economy, particularly in the construction, and use, of the built environment and land, and the sustainable management of mineral resources.
 - Directing development away from areas at risk of flooding.
- 3.11 Prosperity for All: A Low Carbon Wales Delivery Plan 2019, is a document that outlines the foundations for Wales to transition to a low carbon nation. The plan begins the process of putting in place the systems and policies required to achieve long term targets across key areas such as agriculture, land use, transport, energy, the public sector, industry and business, waste and homes. By 2050, it is Welsh Government's aim to have reduced emissions by at least 80% (against a 1990 baseline).
- 3.12 An assessment was undertaken by Snowdonia National Park officers in early 2021, in order to look at how policies and strategies within the Local Development Plan and Cynllun Eryri;
 - Contribute to producing CO₂ and to what degree
 - Actively reduce carbon and to what degree
 - Contribute to the absorption of carbon and to what degree
- 3.13 The assessment of the current LDP concluded that the policies and strategies within it were effective in actively reducing carbon and that policies also contributed to the absorption of carbon. For example Policy Dd (Climate Change) within the plan enables the conservation and protection of woodlands, upland soils and peatland areas to assist in carbon retention. Its fundamental that the replacement Plan provides a clear steer and continues to address the causes and effects of climate change. It is essential that future development is sustainably managed within the National Parks environmental and carbon limit. During May 2021, Dr Chris Jones (Tyndall Centre) produced

a document entitled 'Setting Carbon Budgets for Snowdonia'. The document looked to present climate change targets for the National Park, informed by the latest science on climate change and defined in terms of science based carbon budget setting. The assessment concluded that in order for the National Park to make a 'fair' contribution towards the IPCCParis Agreement, it needed to:

- Stay within a maximum cumulative carbon dioxide emissions budget of 1,201 thousand tonnes (ktCO₂) for the period of 2020 to 2100. At 2017 CO₂ emissions levels, this budget would be spent within 6 years from 2020
- Initiate an immediate programme of CO2 mitigation to deliver annual cuts in emissions averaging 14.2% to deliver a Paris Agreement aligned carbon budget. These reductions require national and local action, and could be part of a wider collaboration within the National Park
- Reach zero or near zero carbon no later than 2039.
- 3.14 The Authority has also commissioned Small World Consulting, to undertake an assessment of Snowdonia National Park's carbon footprint and a proposed pathway to net zero, the results of which will be published during 2022.
- 3.15 In March 2022, Gwynedd Council published their 'Climate and Nature Emergency Plan' lasting the period between 2022 and 2030. The aim of the plan is to outline the steps that they will take by 2030 to ensure the ambition of becoming a net zero council is met. The plan focuses on making changes to the topics listed below, in order to ensure that the net zero ambition is met;
 - Buildings and energy
 - Mobility and transport
 - Waste
 - Governance
 - Procurement
 - Land Use
 - Ecology
- 3.16 The plan will be monitored regularly as part of the council's internal performance monitoring process.

Green Infrastructure

- 3.17 Green infrastructure has a key setting within Planning Policy Wales (PPW) (edition 10) and Future Wales: The National Plan 2040. PPW notes that green infrastructure is the network of natural and semi-natural features, green spaces, rivers and lakes that intersperse and connect places.
- 3.18 Green Infrastructure comprises of features such as;
 - Woods
 - Street trees
 - Ponds, streams, lakes and wetlands
 - Meadows and grasslands
 - Roadside verges

- Parks and gardens (open areas that once held buildings brownfield land)
- Landscaped grounds around offices and factories
- Green roofs and green walls
- Any features with plants or water
- 3.19 At a local scale these might comprise of parks, fields, public rights of way, allotments, cemeteries and gardens. At smaller scales individual urban interventions such as street trees, hedgerows, roadside verges and green roofs/walls can all contribute to green infrastructure networks.
- 3.20 These features provide a range of natural functions and uses, by improving our connectivity through footpaths and cycle paths; by generating space for nature by linking habitats, establishing recreational facilities and 'green' our urban areas making them more resilient to the impact of climate change. NRW note that the ecosystem benefits that could potentially be derived from urban greenspace are substantial. In the past, the importance of these areas in terms of general health and well-being wasn't always appreciated, meaning their potential was never realised. Improvements in green infrastructure can also result in the reduction of noise pollution, soaking up rainstorm water, trapping air pollution and creating places for exercise.
- 3.21 PPW notes that the planning system should protect and enhance green infrastructure assets and networks. Additionally the protection and enhancement of bio-diversity must be carefully considered as part of green infrastructure provision. The quality of the built environment should be enhanced by integrating green infrastructure into development through appropriate site selection and use of creative design. With careful planning and design, green infrastructure can embed the benefits of bio-diversity and ecosystem services into new development and places. There are multiple ways of incorporating green infrastructure, dependent on the needs and opportunities a site presents. Landscaping, green roofs, grass verges, sustainable urban drainage and gardens are examples of individual measures that can have wider cumulative benefits, particularly in relation to biodiversity and the resilience of ecosystems as well as in securing the other desired environmental qualities of places.
- 3.22 PPW notes that planning authorities should adopt strategic and proactive approaches to green infrastructure and biodiversity by producing up to date inventories and maps of existing green infrastructure. Titled 'Green infrastructure assessments', these should be used to develop a map based evidence resource and they should draw from the evidence base provided by Area Statements and well-being assessments and be integrated into development plans. Further information on the implications of green infrastructure to the plan review can be found at the end of this chapter.

Phosphates

- 3.23 In 2016 higher phosphorous standards and targets were set by the Joint Nature Conservation Committee (a public body that advises the UK government and devolved administrations), and in 2021 NRW published evidence which showed that over 60% of riverine special areas of conservation (SAC) waterbodies, failed against the revised phosphorous standards.
- 3.24 As part of their LDP process, Wrexham County Borough Council produced "The Dee Catchment Phosphorous Reduction Strategy" (alongside Flintshire County Council) in November 2021. It was credited by the Planning Inspector as being the first of its kind in Wales, and it was created due to the fact that a compliance test by NRW found that the River Dee and Llyn Tegid SAC failed to meet the new standards and thresholds.

- 3.25 In terms of Snowdonia National Park, an assessment was undertaken during January 2022 to try and understand the potential planning and development impact of NRW's phosphate planning advice for Snowdonia's river SAC catchments. In terms of the river SAC catchments affected within the National Park, they include; Gwyrfai, Glaslyn, Dee and the Eden. Of these, parts of the Dee SAC fails to reach these new standards.
- 3.26 In terms of settlements affected by the new phosphate standards, within the current Eryri Local Development Plan, it is estimated that 4 allocated sites (of which are housing) are affected. This equates to around 28 open market units and 50 affordable housing units. When amending the Plan it will be necessary to assess the impacts of phosphate strategies on sites and allocations within the National Park.
- 3.27 The implications for Snowdonia National Park, and the review process are discussed further at the end of the chapter.

Strategic Flood Consequences Assessment (SCFA)

- 3.28 A revised TAN 15 was due to be published during 2022, but has since been delayed until mid-2023. The revised TAN will contain stricter guidance for development, which includes brownfield land only development in areas of risk and higher thresholds for flood defences
- 3.29 Part of the reason for the delay is so that Local Planning Authorities (LPAs) can adequately plan for the new flood risk areas, especially when forming Local Development Plans or undergoing review processes.
- 3.30 During December 2021, Welsh Government wrote to all Local Authorities in Wales, requesting that their SFCA's be updated in order to reflect the Flood Mapping for Planning (FMfP) which is part of the new TAN15. The new FMfP (in contrast to the previous TAN's Development Advice Maps), takes into account the risks of climate change within the flood risk maps.
- 3.31 In response to this, Gwynedd Council, Anglesey Council and Snowdonia National Park have appointed Ymgynghoriaeth Gwynedd Consultancy (YGC) to update the assessments of sites, and allocated sites, within the Local Development Plans. These sites vary from residential sites and allocations; employment and industrial sites and the designated enterprise zones.

Area Statements

- 3.32 Area Statements produced by NRW cover seven separate parts of Wales, with the north west Wales Area Statement being relevant to Snowdonia National Park. Their purpose are to outline the key challenges that face the locality; what can be done to meet those challenges and how we can better manage natural resources for the benefit of future generations.
- 3.33 The Area Statements are updated regularly and improved upon year on year as more data and information is gathered. The key themes for the north west Wales area included 'Ways of Working'; 'Climate and nature emergency'; 'Reconnecting people with nature'; 'Encouraging a sustainable economy'; 'Supporting sustainable land management'; 'Opportunities for resilient ecosystems'.
- 3.34 It has been noted that many ecosystems within our natural environment are in decline, and there is a need to find more sustainable ways to manage, protect and enhance these natural assets.

Wales Marine Plan

- 3.35 The Wales Marine Plan was published during November 2019, and it is the first marine plan for Wales and represents the start of a process of shaping our seas to support economic, social, cultural, and environmental objectives. Marine planning will guide the sustainable development of the marine area by setting out how proposals will be considered by decision makers.
- 3.36 The document is a marine plan for the inshore and offshore Welsh marine plan regions. The plan and supporting material should be used by applicants to shape proposals and licence applications, public authorities to guide decision making and other users to understand Welsh Government's policy for the sustainable development of the Marine Plan area. It is a 20 year plan and will be reviewed every three years.

The National Strategy for Flood and Coastal Erosion Risk Management in Wales

- 3.37 This document was published in October 2020, and it is the second National Strategy on Flood and Coastal Erosion Risk Management (FCERM) for Wales, replacing the 2011 strategy. It is prepared under the terms of the Flood and Water Management Act 2010.
- 3.38 The strategy sets out how Welsh Government intends to manage the risks from flooding and coastal erosion across Wales. It sets objectives and measures for all partners to work towards over the life of the document (which will be 10 years unless significant policy updates are required prior to that time).
- 3.39 Whilst measures are designed to be clear and deliverable over the next decade, the strategy has been drafted with a longer term, strategic view, recognising the nature of flood and coastal erosion risk with respect to the challenges of climate change. In this way it will work alongside other strategic plans for shoreline management, infrastructure and planning to set out the direction Welsh Government want to take.
- 3.40 A specific reference within the document, which indirectly may affect the National Park, is a section about Fairbourne, Gwynedd. The village sits just outside the National Park boundary. Welsh Government note that Fairbourne sits on a low-lying sandbar behind coastal and estuarine defences which will become increasingly difficult to manage. The defences have been earmarked for managed realignment in the Shoreline Management Plan as this is considered to be the most sustainable solution to keep residents safe in the long term. In Wales, 95 coastal areas will move from a 'holding the line' policy (defending) to 'no active intervention' or 'managed realignment' by 2100. Around 40 of those areas may require relocation of property. A policy of managed realignment does not mean the complete withdrawal of support. The Welsh Government continue to provide funding for defences, maintenance and adaptation studies in Fairbourne. Since 2013, £8 million has been invested to keep its residents safe, plan ahead and adapt. It is possible that this may mean some relocation of residents/households in the future, and so the developments in Fairbourne will need to be watched carefully in the future.

Nature Recovery

- 3.41 There is a key focus on reversing biodiversity decline and the importance of resilient ecological networks which are vital for nature recovery and for health and wellbeing purposes. The Covid-19 pandemic has also highlighted the importance of access to green spaces.
- 3.42 Welsh Government's 'Building Better Places July 2020' notes the need for maximising environmental protection and limiting environmental impact. These will be measured against outcomes which include:
 - resilient biodiversity and ecosystems
 - distinctive and special landscapes
 - integrated green infrastructure
 - appropriate soundscapes
 - reduced environmental risks
 - manage water resources naturally
 - clean air
 - reduced overall pollution
 - resilience to climate change
 - distinctive and special historic environment

Environment (Wales) Act 2016

- 3.43 This legislation introduced by Welsh Government puts in place the legislation needed to plan and manage Wales' natural resources in a more proactive, sustainable and joined-up way. The act received Royal Assent on 21 March 2016. The act positions Wales as a low carbon, green economy, ready to adapt to the impacts of climate change.
- 3.44 Policies within the Local Development Plan (2016-2031) work towards the aims of this act and specific policies within it are included with the aim protecting biodiversity and the environment.

Future Wales 2040

- 3.45 Future Wales The National Plan 2040 is Welsh Government's national development framework, setting the direction for development in Wales up until 2040. Adopted during February 2021, it is a development plan with a strategy for addressing key national priorities through the planning system. Some sections of the document, which are relevant to this chapter of the AMR include;
- 3.46 In terms of energy production, the potential siting of a Small Modular Reactor (SMR) at Trawsfynydd is referenced within this document. The document notes that "Trawsfynydd is a potential site for a Small Modular Reactor, building on the existing sector-specific technical capacity and expertise available locally and creating a new nuclear industry growth zone. The site is in an unique position having previously been a former nuclear power station with the necessary infrastructure and local skills in place".
- 3.47 The document also notes the commitment towards "developing a national forest through the identification of appropriate sites and mechanisms. Actions to safeguard proposed locations for the national forest will be supported". The Welsh Government has set a target to increase woodland

cover in Wales by at least 2,000 ha per annum from 2020. New forest plantations is currently a land management matter and does not constitute development in planning terms. It is unclear at this stage how the national policy included in 'Future Wales – The National Plan 2040' will be applied through the planning process. In land management terms increasing woodland cover could have a considerable impact on the landscape of Eryri and the future sustainability of small family farms.

3.48 Future Wales: The National Plan 2040 highlights Welsh Government's ambition to see biodiversity enhancements across Wales and as part of the planning process and applications. Planning authorities need to ensure that developments minimise impacts and provide opportunities for biodiversity enhancements, to allow species to adapt and/or to move them to more suitable habitats.

MF01

Objective	Protecting, Enhancing and Managing the Natural Environment.				
Key Policies Development Policy 2: Development and the Landscape (2)		Related Policies Strategic Policy D: Natural Environment (D) Strategic Policy Dd: Climate Change (Dd)			
Indicator	Target	Outcome		Trigger Point	
Area of undeveloped coast 3,499 ha.	No significant loss of undeveloped coast	AMR No 1:	No significant loss of undeveloped coast.	1 or more developments resulting in significant loss	
		AMR No 2:	No significant loss of undeveloped coast.	for 3 consecutive years.	
		AMR No 3:	No significant loss of undeveloped coast.		
		AMR No 4:	No significant loss of undeveloped coast.		

Analysis

There were five permissions in an Undeveloped Coastal area during this period, with three relating to changing the planning condition(s). One involved the demolition of a kayak store, storage sheds and existing changing rooms and then renovating the site and erecting an outdoor activities building. The last one involved the erection of a flood prevention wall (1.1 metres), extending along the north/north east boundary of Barmouth Bay Holiday Park, near the Ysgethin River.

Therefore it is not considered that there has been a significant loss of undeveloped coastline during this monitoring period.

Action Development plan policies are being implemented effectively.

MF02

Objective	Protecting, En	hancing and N	ancing and Managing the Natural Environment.			
Key Policies Development Development Landscape (2)	Policy 2: and the	Related Policies				
Indicator	Target	Outcome		Trigger Point		
Area of SPA, SAC, SSSI or Ramsar sites lost to development.		AMR No 1: AMR No 2: AMR No 3: AMR No 4:	SSSI and RAMSAR are negatively affected. No areas of SPA, SAC, SSSI and RAMSAR are negatively affected.	No loss		
		AWIIT INO 4.	SSSI and RAMSAR are negatively affected.			

Analysis

- **SPA** Three applications intersecting an SPA were permitted during this monitoring period. These were for an application for an interpretation board in Dinas Mawddwy and two applications to cancel or modify a planning condition. It is not considered that the permissions had an adverse effect on the SPA they intersected.
- SAC Fifteen applications which intersected a SAC were given permission during this monitoring period. Two applications were refused (one for converting a shed to holiday accommodation in Bontddu, and another for locating two shepherd's huts for use as holiday accommodation in Dolgellau) and one was withdrawn. The permitted applications included five applications to cancel or modify a planning condition; request for an interpretation board in Dinas Mawddwy; an application from the Zip World company, for the installation of six short-term self-catering holiday units on their site; planning permission (notice under Part 24 of the Town and Country Planning Act) to erect a 15m high telecommunications pole in Maes Parcio Ogwen, Nant Ffrancon and an application to demolish an existing kayak store, storage sheds and changing rooms and then renovate the site and erect an outdoor activities building. The rest of the applications related to developments for households, for example extensions or building a garage.
- SSSI 26 applications were permitted either within the SSSI area or intersecting them. Out of these 26, six were applications to cancel or modify a condition and two related to the permission of listed buildings. Eight applications were permitted for household developments such as extensions, garage construction etc. There was an application for the installation of an interpretation board in Dinas Mawddwy; application for the installation of a floating pontoon on Llynnau Mymbyr; an application to build three classrooms in Plas y Brenin, Capel Curig and an application for maintenance work on Llyn Celyn Reservoir. An application was permitted for the Zip World company, for the installation of six short-term self-catering holiday units on their site (along with the creation of paths and associated works), and permission was granted to convert a personal annex into one holiday cottage to be installed at Pen y Bont Hotel, Tal y Llyn. Permission was granted to erect a flood prevention wall (1.1 metres), extending along the north/north east boundary of Barmouth Bay Holiday Park, near the Ysgethin River. There was also planning permission (notification under Part 24 of the Town and Country Planning Act) to erect a 15m high telecommunications pole in Maes Parcio Ogwen, Nant Ffrancon. The rest of the permissions were general work on buildings..
- RAMSAR Two applications were permitted, which partly intersected a RAMSAR designation. The consents related to the repeal/modification of a planning condition and to change the use of a roof from dark gray zinc to dark gray 'EDPM', and to remove cladding from parts of external walls at Gwersyll yr Urdd, Glanllyn..

It is considered that no areas of SPA, SAC, SSSI and RAMSAR are negatively affected due to the permitted developments, and that there is no new development of a nature that can affect the designations.

Action Development plan policies are being implemented effectively.

MF02a

Objective	Protectin	g, Enhancing	Enhancing and Managing the Natural Environment.			
Key Policie	S	Related Po	licies			
Developmen	nt Policy					
2: Developr	ment and					
the Landsca	ape (2)					
Indicator	Target	Outcome		Trigger Point		
Dark skies			It is not considered that Dark Sky core areas are negatively affected It is not considered that Dark Sky core areas are negatively affected			
		AMR No 3:	It is not considered that Dark Sky core areas are negatively affected			

Analysis

15 applications were permitted within (or were intersecting) Dark Sky core areas during this monitoring period. These developments included;

- . Demolition of a garage and construction of a two-storey extension at the rear and a single-storey extension on the side of a dwelling in Nant Gwynant.
- . Conversion of an existing annex to one holiday cottage to be let in Tal y Llyn, Tywyn.
- Build a separate garage and create a new vehicle/pedestrian access in Talyllyn.
- Extending existing decking on a cabin in Bronaber Holiday Village, Trawsfynydd.
- Demolition of an existing single-storey structure and sun room, and construction of a singlestorey extension as well as expanding the size of a skylight on the house, in a dwelling in Trawsfynydd.
- Retrospective application to modify plans permitted in a previous application for a change of use of site manager's accommodation to a cafe and bar in Trawsfynydd Holiday Village, Bronaber.
- An amendment to a previous planning permission which included an increase in the height of a single pitched roof to allow the use of slate as materials together with the inclusion of skylights, in a property in Trawsfynydd.
- Construction of an auxiliary spillway, water retention channel and underground flow
 measurement chamber, reconfiguration of the existing car park and diversion of an underground
 high voltage cable, including ecological and landscape mitigation measures. This work together
 with enabling work including the provision of transport roads, storage/installation areas for
 materials, local road improvements, the site compound and welfare facilities and vehicle parking
 at Llyn Celyn Reservoir.. Building a single storey side extension, installing skylights to the rear
 view and covering the existing porch with stone, in a property in Nant Gwynant.
- Installation of a pay and display machine in a car park in Beddgelert
- Erection of two agricultural buildings in Parc near Y Bala.
- Four applications to cancel or modify planning conditions (traffic management plan, roof construction materials, relating to an application to build a telecommunications mast and modifications to 'bunkhouse' accommodation)

• .

In the case of some of the applications permitted, they do not have a dark sky policy, or assessment, where there should be one. This will be considered moving forward and it is felt that additional guidance and training is needed for officers to ensure it is effectively listed as a consideration and/or constraint with all relevant applications. As regards the assessments that were included with applications (and the nature of the developments without an assessment) the desired result was obtained, and so it is not considered that Dark Sky core areas are negatively affected due to the developments that were permitted.

Cti	

Development plan policies are being implemented effectively. However it is felt that there is a need for additional training to be given to officers to ensure all relevant applications consider dark sky implications where applicable.

MF02b

Objective	Protecting, Enhancing and Managing the Natural Environment.				
Key Policies	Related Policies				
Development Policy 2	2: Development and	Strategic Policy D: Natural Environment (D)			
the Landscape (2)					
Indicator	Target	Outcome		Trigger Point	
Dyfi Biosphere	No significant net loss	AMR No 1:	It is not considered that the Dyfi Biosphere area was negatively affected. It is not	No loss	
			considered that the Dyfi Biosphere area was negatively affected.		
		AMR No 3:	It is not considered that the Dyfi Biosphere area was negatively affected.		
Analysis		AMR No 4:	It is not considered that the Dyfi Biosphere area was negatively affected.		

Analysis

Two applications were given permission which intersected the core area of the Dyfi biosphere during this monitoring period. The two applications related to the cancellation/modification of a planning condition on 'The Wharf' site in Aberdyfi (one including a change to working hours, the other for conditions for starting construction work). It is not considered that the Dyfi Biosphere area was negatively affected..

	Action	Development pla	an policies are be	eing implemented effectively.
--	--------	-----------------	--------------------	-------------------------------

MF02c

Objective	Protecting, Enhancing and Managing the Natural Environment.				
Key Policies	Related Pol	icies			
Strategic Policy D: N					
(D)					
Indicator	Target	Outcome		Trigger Point	
Natural heritage and	Increase in areas	AMR No 1:	N/a		
Natura 2000	improved	AMR No 2:	N/a		
improvements via		AMR No 3:	N/a		
S106/conditions or		AMR No 4:	N/a		
other factors					
Analysis					

Analysis

Planning Policy Wales (PPW) 10 sets out that "planning authorities must seek to maintain and enhance biodiversity in the exercise of their functions. This means that development should not cause any significant loss of habitats or populations of species, locally or nationally and must provide a net benefit for biodiversity". The Authority has been actively securing biodiversity enhancements when considering development proposals. Securing a net benefit for biodiversity requires a pragmatic response to the specific circumstances of the site. If biodiversity loss cannot be completely avoided (i.e. maintained), and has been minimised, officers will consider the need to compensate for loss and look for and secure enhancement opportunities. A net benefit for biodiversity can be secured through habitat creation and/or long term management arrangements to enhance existing habitats, to improve biodiversity and the resilience of ecosystems. Securing a net benefit for biodiversity is not necessarily onerous; through understanding local context, it is possible to identify new opportunities to enhance biodiversity.

Action Development plan policies are being implemented effectively.

MF04

Objective	Objective Protecting, Enhancing and Managing the Natural Environment.				
Key Policies		Related Policies			
	icy A: National				
	poses and				
Sustainable D	evelopment (A)				
0, , , ,					
	icy D: Natural				
Environment (Out same		Trimon Daint	
Indicator	Target	Outcome	Nia and Cartina	Trigger Point	
Amount of	No	AMR No 1:	No applications were	1 development	
development	development		considered unacceptable in		
(by TAN 15	permitted that		terms of the potential		
category) not allocated	conflicts with	AMD No O	consequences of flooding		
in the LDP	TAN 15 (not including	AMR No 2:	No applications were		
permitted in	those		considered unacceptable in terms of the potential		
the C1 and	considered		consequences of flooding		
C2	exceptions in	AMR No 3:	No applications were		
floodplain	TAN 15)	AIVIIX INO 3.	considered unacceptable in		
not meeting	174110)		terms of the potential		
the TAN 15			consequences of flooding		
tests.		AMR No 4:	No applications were		
		,	considered unacceptable in		
			terms of the potential		
			consequences of flooding		
Anglyoig			, committee of moderning		

Anaiysis

C1 – Nine developments were permitted, which were within or partly within a C1 area during this monitoring period. These permissions included; an application to modify a Planning condition; application for listed building consent; 3 developments relating to a personal household (extension, chimney removal and application to keep a shed); an application to locate a temporary catering cabin in Beddgelert; installing a new generator on a raised platform in Beddgelert and an extension on the Plas yn Dre site, Bala. There was also an application to change the use of the ground floor of a former tattoo studio to provide additional residential accommodation to the dwelling on the upper floors.

C2 – Nine developments were permitted which were within, or partly within, a C2 area during this monitoring period. There was one application for a non-material amendment to planning permission in order to amend the design of an extension; there was an application for the construction of an agricultural building on existing farmland; applications for the installation of a floating pontoon on Llynnau Mymbyr; two separate applications for an extension on the existing property; an application for the conversion of an outbuilding to create additional living accommodation to the main house and 3 applications for developments on personal property (extension, installation of skylights). An application/certificate of lawful use was permitted to establish the lawful use for part of the first and second floors (residential use (C3) comprising a total of two flats, in Dolgellau.

Following the assessments and their conclusions, no applications were considered unacceptable in terms of the potential consequences of flooding, and each development proposal was consulted with NRW. NRW advised that additional information such as Flood Action Plans, Flood Consequences Assessments and Flood Risk Activity Permits be included as part of some of the schemes, but otherwise raised no concerns.

MF05

Objective	Protecting, Enhanc	ing and Managing the Natural I	Environment.
Key Policies		Related Policies	
Indicator	Target	Outcome	Trigger Point
% of new	100% of all	AMR No 1: n/a	30% or more of
developments with	developments of 3	AMR No 2: n/a	new
Sustainable	or more houses	AMR No 3: n/a	development of
Drainage Systems		AMR No 4: n/a	3 or more
(SUDS)			houses without
			SUDS.

Analysis

From 7th January 2019, all new developments of more than one dwelling house or where the construction area is 100m² or more, will require Sustainable Drainage Systems (SuDS) for surface water. SuDS on new developments must be designed and built in accordance with the Statutory SuDS Standards published by the Welsh Ministers and SuDS Schemes must be approved by the local authority acting in its SAB role, before construction work begins.

Action Development plan policies are being implemented effectively.

MF07

Objective	Protecting, Enhancing and Managing the Natural Environment.			
Key Policies		Related Policies		
Indicator	Target	Outcome		Trigger Point
Area of open space (68.5 ha) and green	No significant net loss	AMR No 1:	No significant loss	1 development resulting in
wedge (54.7 ha)		AMR No 2:	No significant loss	significant loss for 3
		AMR No 3:	No significant loss	consecutive years or 3
		AMR No 4:	No significant loss	developments resulting in significant loss
Analysis				in 1 year

Analysis

• Open Spaces: Six applications were permitted within areas of open space during 2022/2023 and one further application related to the granting of a certificate of Lawful Use (Proposed Use) to build a raised platform and a new hard standing within a curtilage. In terms of the seven planning applications that were permitted, they included; demolishing an existing single-storey extension and building a two-storey extension in Dolgellau; an application for the construction of an extension and garage

in Gellilydan; an application for the modification and extension of a balcony in Aberdyfi; changing the use of part of an agricultural field to form an extension to a property near Bala; retrospective application to retain an underground heat pump system near Llwyngwril; and an application to replace existing wooden windows with Upvc windows (8 on the front, 4 on the side, and 6 on the rear view) in a property in Llanbedr..

• **Green Wedges:** Five applications were permitted within a green wedge area during 2022/2023, two of these were applications to modify or cancel a Planning condition and the other three were applications relating to developments to personal property such as an extension and new porch, a new extension and balcony and another extension to a property near Harlech.

It is not considered that there has been a significant loss to areas of Open Spaces and/or Green Wedges during this monitoring period. A request to change the use of part of an agricultural field to form an extension to a property near Bala was justified by noting that it is not considered that the use of the land and a small part of the designation as an additional curtilage would have a detrimental effect on the Open Space area. The application will include planting and additional conditions to improve the designation and prevent further development.

Action Development plan policies are being implemented effectively.

MF08

Objective	Protecting, Enhancing and Managing the Natural Environment.			
Key Policies		Related Policies		
Indicator	Target	Outcome		Trigger Point
Monitor planning	No inappropriate	AMR No 1:	No	1 development
applications and	development		inappropriate	resulting in loss
decisions within the			development	of openness
Green Wedge		AMR No 2:	No	
			inappropriate	
			development	
		AMR No 3:	No	
			inappropriate	
			development	
		AMR No 4:	No	
			inappropriate	
			development	

Analysis

Five applications were permitted within a green wedge area during 2022/2023. Two of these were applications to modify or cancel a Planning condition and the other three were applications relating to developments to personal property such as an extension and new porch, a new extension and balcony and another extension to a property near Harlech..

These were not considered to be inappropriate, or 'new' developments within areas of Green Wedge and therefore the policy is being implemented effectively.

Action Development plan policies are being implemented effectively.

MF11

Objective	Protecting, Enhancing and Managing the Natural Environment.			
Key Policies		Related Policies		
Indicator	Target	Outcome	Trigger Point	
Monitor progress of	Monitor Progress	AMR No 1: n/a		
the Shoreline		AMR No 2: n/a		
Management Plan		AMR No 3: n/a		
		AMR No 4: n/a		
Analysis				

Analysis

The first Wales Marine Management Plan was published by Welsh Government on the November 12 2019. Follow up discussions with Welsh Government will be undertaken in order to see how the National Park can contribute to the success of the Plan.

In addition to this, and relevant to the amendment of the Local Development Plan, discussions will be held between officers from the National Park and officers from Gwynedd Council and Gwynedd Consultancy in order to consider work relating to the Shoreline Plan.

Action

Development plan policies are being implemented effectively.

Further research and considerations to inform an amendment of the Eryri LDP

- 3.49 'Future Wales 2040' national plan does highlight the potential of a SMR being located at Trawsfynydd in the future. It will be important for the Authority to be involved in future discussions about the possibility of the SMR being located in Trawsfynydd and its implications for the National Park. Currently there are ambitions to bring forward a programme which would involve construction for an SMR, at the Trawsfynydd site, to begin in 2027. Current ELDP policies recognise that this site could accept low carbon energy businesses and energy generation technologies, provided there are no negative effects on the landscape.
- 3.50 It will be important that the review of the Eryri LDP focuses on reversing biodiversity decline and gives preference to the provision of nature-based solutions, including green infrastructure. Resilient ecological networks are also integral to health and well-being and forms part of the response to climate change.
- 3.51 As mentioned previously in par 3.9, 'Future Wales 2040' also contains Policy 15, which is a commitment to the designation of a National Forest. Whilst details about, scale and location and how it relates to the planning process are unclear at this point its landscape impact and potential economic and social implications will need to be considered further.
- 3.52 Consideration will need to be given towards 'Green Infrastructure Assessments' and the need to draw from the evidence base provided by the NRW Area Statements in order to consider how significant benefits can be delivered through green infrastructure. This may involve identifying opportunities to improve water management (such as flood mitigation and sustainable drainage systems), air quality, and adaptations of ecosystems habitats and species to climate change. Planning authorities will need to ensure that development minimises impact and provides opportunities for enhancement, which is linked to Welsh Government's bio-diversity gain goals. Planning authorities will also need to encourage the appropriate management of features of the landscape which are of major importance for wild flora and fauna in order to complement and improve the Natura 2000 network. The assessments will need to be regularly reviewed to ensure information on habitats, species and features are kept up to date, and could be incorporated into future annual monitoring reports

3.53 In terms of Area Statements, the key themes for the north west Wales area include;

- Ways of working Area Statements will begin the ongoing way of collaborative working
- Climate and environment emergency Stakeholders identified the climate and environment emergency as the most important and overarching theme for the north west Wales area
- Encouraging a sustainable economy process to develop sustainable opportunities for the economy and the environment. This includes identifying sustainable approaches to economic opportunities that enhance the natural resources unique to the area.
- Reconnecting people with nature creating opportunities to access and understand the value of the countryside so that communities can reconnect, understand, engage and influence the creative use of the local nature environment
- Opportunities for a resilient ecosystem ensuring we all work together to improve ecosystem resilience in the area. A need to reverse decline, and act to enrich biodiversity

- Supporting sustainable land management working with air, land and water managers across north west Wales to promote and develop sustainable resource management contributing to the health of all life in the area.
- 3.54 Further consideration and assessments will need to be undertaken regarding the issue of phosphates during the LDP amendment process. Following on from the 'Dee Catchment Phosphorous Reduction Strategy' undertaken as part of Wrexham County Borough Council's LDP process, it may be the case that a similar assessment and strategy be undertaken for the SAC river catchments of the National Park.
- 3.55 The pandemic has brought wider environmental issues into focus and has highlighted that the environment and climate change need to be prioritised in the recovery following the pandemic. The importance of climate change matters will involve an even greater focus within the LDP review. Work currently being undertaken on the subject, specific to the National Park, will help inform if/where policies are currently lacking, or if more could be done, in order to take the Park further into net zero territory.
- 3.56 The Strategic Flood Consequences Assessments currently being undertaken by YGC (on behalf of ENPA, Gwynedd Council and Anglesey Council) will help inform the amendment process and the process of selecting sites within the review itself.

Case Studies

Small hydro-power schemes

There were no new hydro power schemes granted permission (or submitted) during this monitoring report period (2022-2023).

The National Park Authority is keen to support the deployment of renewable and low-carbon technologies where they do not compromise the purposes of National Park designation or the Special Qualities as listed in the LDP. Whilst there have been a small number of planning consents for domestic scale wind turbines and solar pv arrays, the need to protect the landscape and visual amenity of the area predicates that deployment of these particular technologies is constrained.

In previous years, there was a significant uptake in micro hydro-power schemes. These are somewhat easier to accommodate in sensitive landscapes as are they are limited to small run-of-river schemes on upland streams where the penstock can be buried and the turbine houses are of a modest size and designed to blend into the agricultural landscapes or are close to other agricultural buildings on farmsteads.

113 new hydro schemes have been permitted in Snowdonia since the first Eryri Local Development Plan (2011-2026) was adopted, with a generating capacity of some 7.5619MW (the actually capacity may be higher as the capacity is not known for all applications, especially the microgeneration units). Most of these hydro schemes are agricultural diversification, creating extra income on farms.

The table below shows the number of applications for hydro-power schemes in Snowdonia since the adoption of the Eryri Local Development Plan

	Permitted	Refused	Withdrawn
Number	113	19	3

Although it is acknowledged that the number of suitable sites is finite and that environmental and ecological constraints may preclude further significant development larger schemes, the National Park is, nevertheless, making a contribution to reducing demand for fossil-fuels through the generation of renewable energy and supporting income generation for farmers who can export excess electricity to the national grid.

4 PROTECTING AND ENHANCING THE CULTURAL HERITAGE

This section delivers a response to the following objectives:

To understand, value, protect and enhance the area's historic environment including archaeological remains and historical landscapes, and to promote development that enhances Snowdonia's built heritage and townscape.

To protect and enhance the natural beauty of the National Park's landscape by ensuring that development meets good sustainable design standards and respects the 'Special Qualities' of the area and the purposes of the National Park.

The Historic Environment Act (2016) Bill

- 4.1 The Historic Environment Act (2016) offers more effective protection to listed buildings and scheduled monuments, enhance existing mechanisms for the sustainable management of the historic environment and introduce greater transparency and accountability into decisions taken on the historic environment. The Local Development Plan (LDP) 2016-2031 has given consideration to the Act and consideration will also be given to the Act in drafting the Historic Environment SPG. The LDP has also included a Policy protecting Candidate World Heritage Sites, safeguarding the now designated World Heritage Site, 'The Slate Landscape of North-West Wales'. This enabled the protection, conservation and enhancement of prospective World Heritage Sites which was beneficial in securing the designation. Protection needs to be given to sites that are within the National Park on the tentative list of World Heritage nominations with UNESCO in the future.
- 4.2 The Dolgellau Townscape Heritage project offers eligible property owners an opportunity to receive a grant to repair buildings, restore lost architectural features along with bringing empty floors back into economic use. Another objective of the initiative is to promote awareness of the town's heritage and encourage the community and visitors to have greater involvement in their cultural heritage. An update for the Dolgellau Townscape Heritage Project is within the Case Study section of this chapter.
- 4.3 The Authority is also continuing with the new project to manage Snowdonia's 14 Conservation Areas. Funded by the Welsh Government's *Sustainable Landscapes, Sustainable Places* fund, the aim of the project, with the assistance of Chambers Conservation, is to ensure that sustainable conservation can enhance Conservation Areas to the future. The first phase of this project from October 2021 March 2022 included working with the Conservation Areas local communities and interest groups to develop Appraisals and Management Plans. These plans included a statement of significance and action plan to sustainably conserve and enhance the Areas, with a particular emphasis on making them more energy efficient. The Authority is committed to ensuring that Conservation Areas are protected from inappropriate development and that where possible the area and setting are enhanced. However, two of the major challenges facing our Conservation Areas today are the Climate Change Agenda and the lack of understanding the function and significance of the buildings within these designated areas.
- 4.4 Regarding the Climate Change agenda, much of the building stock in these Conservation Areas are traditional buildings which are identified as not very energy efficient. Energy efficiency may be further constrained by the additional planning regulatory requirements relating to home improvements such as solar panels and double-glazing. These additional constraints can lead to

confusion among property owners regarding improving the efficiency of properties, which can lead to no action or inappropriate action being taken. It can also lead to inconsistent advice from officers. Local builders may occasionally also make inappropriate home improvements that can have an adverse effect on the Conservation Areas but can also make a building more inefficient. A conservation area appraisal is the foundation for positive management of these areas to ensure appropriate as well as sustainable development. Specifically, the Appraisals define what is important about the areas but also, through analysis, start to identify where issues, opportunities, and other factors lie. The subsequent Management Plans provide a framework to effectively manage the Conservation Areas, enhancing and protecting their special character in a positive and pro-active way, and providing those who live, work, invest in and manage the areas with effective guidance. There is an update on the Conservation Areas Project in the Case Study section of this chapter.

Related Policies Strategic Policy Ff: Historic Environment (Ff) Related Policies Development Policy 6: Sustainable Design and Materials Development Policy 7: Listed and Traditional Buildings Development Policy 8: Protection of Non Designated Sites Development Policy 9: Conversion and change of use of rural buildings Indicator Preparation & By 2019 AMR No 1: Preparation underway AMR No 2: Preparation underway AMR No 3: Preparation underway AMR No 3: Preparation underway but delayed due to other work commitments AMR No 4: Preparation underway but delayed due to other work commitments Panalysis SPG preparation is underway in order to support the adopted policies but has been delayed due to other work commitments.	Objective	To understand, value, protect and enhance the area's historic environment including archaeological remains and historic landscapes and to promote development that enhances Snowdonia's built heritage and townscape. To protect and enhance the natural beauty of the National Park's landscape by ensuring that development meets good sustainable design standards and respects the 'Special Qualities' of the area and the purposes of the National Park.			
Development Policy 9: Conversion and change of use of rural buildings Trigger Point	Strategic Policy Ff: H	Historic Environment Development Policy 6: Sustainable Design and Materials Development Policy 7: Listed and Traditional Buildings			
Preparation & adoption of SPG on Historic Environment Historic Environme			Developmer of use of rur	nt Policy 9: Conve	_
adoption of SPG on Historic Environment AMR No 2: Preparation underway AMR No 3: Preparation underway but delayed due to other work commitments AMR No 4: Preparation underway but delayed due to other work commitments AMR No 4: Preparation underway but delayed due to other work commitments SPG preparation is underway in order to support the adopted policies but has been delayed due to other work commitments.				-	Trigger Point
AMR No 3: Preparation underway but delayed due to other work commitments AMR No 4: Preparation underway but delayed due to other work commitments Analysis SPG preparation is underway in order to support the adopted policies but has been delayed due to other work commitments.	adoption of SPG on	By 2019		underway Preparation	
Analysis SPG preparation is underway in order to support the adopted policies but has been delayed due to other work commitments.			AMR No 3:	Preparation underway but delayed due to other work	
SPG preparation is underway in order to support the adopted policies but has been delayed due to other work commitments.			AMR No 4:	underway but delayed due to other work	
due to other work commitments.					
Action			ipport the add	ppted policies but l	has been delayed
AVIIVII					

Action

Objective	To understand, value, protect and enhance the area's historic environment including archaeological remains and historic landscapes and to promote development that enhances Snowdonia's built heritage and townscape. To protect and enhance the natural beauty of the National Park's landscape by ensuring that development meets good sustainable design standards and respects the 'Special Qualities' of the area and the purposes of the National Park.			
Key Policies Strategic Policy Ff: Historic Environment (Ff)		Related Policies Development Policy 6: Sustainable Design and Materials Development Policy 7: Listed and Traditional Buildings		
		Designated	Sites nt Policy 9: Conve	rsion and change
Preparation & adoption of SPG on Sustainable Design - locally distinct	By 2018	AMR No 1:	underway but delayed due to other work commitments Preparation underway but delayed due to	Trigger Point
		AMR No 3:	underway but delayed due to other work commitments	
Analysis SPC proportion is up	dorwov in order to co	AMR No 4:	Preparation underway but delayed due to other work commitments	has been deleved
SPG preparation is un due to other work com		ipport the add	ppted policies but	nas been delayed

Action

Key Policies Strategic Policy Ff: H (Ff)	To understand, va environment inclu- landscapes and Snowdonia's built he To protect and enh- landscape by ensu- design standards a and the purposes of istoric Environment	to promote to promote to promote the name the name the name the name the name the name that development the National Related Poromote Materials Development Buildings Development Designated	eological remaine development ownscape. tural beauty of the relopment meets the 'Special Qual Park. licies ont Policy 6: Sustaint Policy 7: Lister Sites ont Policy 9: Converse ont	that enhances e National Park's good sustainable
Indicator	Target	Outcome		Trigger Point
Number of	Complete Area	AMR No 1:	Delayed	990. 1 01110
Conservation Areas	Assessments by	AMR No 2:	Delayed	
with up to date Area	2012 and review	AMR No 3:	Underway	
Assessments (14)	every 5 years	AMR No 4:	Have been	
			prepared	
Analysis				
The Conservation Area Appraisals and Management Plans have been drafted along with guidance on improving energy efficiency in traditional buildings within Conservation Areas. The Appraisals and Management Plans have been subject to public consultation, with the next steps including formal adoption as a material planning consideration.				

Action

Key Policies Strategic Policy Ff: H (Ff)	to promote to promote to promote the name the name that development that development the National Naterials	eological remaine development ownscape. tural beauty of the relopment meets the 'Special Qual Park. licies nt Policy 6: Sustai		
	Designated	Sites ont Policy 9: Conve	otection of Non	
Indicator	Target	Outcome		Trigger Point
Number of	Complete	AMR No 1:		
Conservation Areas	Management	AMR No 2:	-	
with up to date	Plans and review	AMR No 3:		
Management Plans	every 5 years.	AMR No 4:	Have been prepared	
Analysis			prepared	
The Conservation Area	Appraisals and Mai	nagement Pla	ns have been dra	afted together with
guidelines on improving energy efficiency in traditional buildings within Conservation Areas. The Evaluations and Management Plans have been subject to public consultation, with the next steps including formal adoption as a relevant planning consideration.				

Key Policies Strategic Policy Ff: H (Ff)	To understand, value, protect and enhance the area's historic environment including archaeological remains and historic landscapes and to promote development that enhances Snowdonia's built heritage and townscape. To protect and enhance the natural beauty of the National Park's landscape by ensuring that development meets good sustainable design standards and respects the 'Special Qualities' of the area and the purposes of the National Park. Related Policies Development Policy 6: Sustainable Design and Materials Development Policy 7: Listed and Traditional Buildings Development Policy 8: Protection of Non Designated Sites Development Policy 9: Conversion and change of use of rural buildings			
Indicator	Target	Outcome	I (Trigger Point
Number of listed	To reduce the	AMR No 1:	303 (2018-19)	
buildings at risk	number of listed	AMR No 2:		
(323)	buildings at risk and monitor the	AMR No 3: AMR No 4:	107	
	reason for	AIVIR NO 4.	107	
	increase in			
	number.			
Analysis				
National Park, which i Risk', and the remaining to the first year assess	Based on the Cadw Assessment in 2022, there are 171 Listed Buildings at Risk in the National Park, which is 9.16%. 61 have been classified as 'At Extreme Risk', 3 'At Serious Risk', and the remaining 107 'At Risk'. When considering this assessment figure compared to the first year assessment of this LDP 2016-2039, the number of Listed Buildings at Risk has decreased significantly.			isk', 3 'At Serious t figure compared
Action	Continue Monitori implemented effect		oment plan pol	icies are being

Objective	To understand, value, protect and enhance the area's historic environment including archaeological remains and historic landscapes and to promote development that enhances Snowdonia's built heritage and townscape.			
	To protect and enh landscape by ensu design standards a and the purposes o	ring that devand respects fithe National	relopment meets the 'Special Qua I Park.	good sustainable
Key Policies Strategic Policy Ff: H (Ff)	istoric Environment	Related Po Developmen Materials		nable Design and
		Developmer Buildings	nt Policy 7: Liste	d and Traditional
		Developmer Designated		otection of Non
		Development Policy 9: Conversion and char of use of rural buildings		
Indicator	Target	Outcome		Trigger Point
Monitor planning applications in and adjacent to Historic Parks and Gardens that may have an impact.	To reduce the	AMR No 1:	None were considered to have an adverse effect on the historic park or its setting.	
		AMR No 2:	None were considered to have an adverse effect on the historic park or its setting.	
		AMR No 3:	None were considered to have an adverse effect on the historic park or its setting.	
		AMR No 4:	12	
Analysis				

There have been 11 planning applications, and one certificate has been approved, for various developments within 100m buffer of historic parks and gardens, all of which were permitted. Seven of these applications were extensions to existing houses and listed buildings, and one for installing double doors on a ground floor flat. There were two applications for car park

improvements including a pay and display machine, and another for an interpretation panel.. There was one application for the erection of a dormer bungalow (open market) in Talybont. Unfortunately Strategic Policy Ff: The Historic Environment, which specifically protects Historic Parks and Gardens from inappropriate development, was not considered during the assessment of this development proposal. However, the application was decided by considering the following policies from the LDPE 2016-2031: A, C, 1, 6, G, 18 and 30. A Certificate of Legality was permitted for lowering the height of the two reactor buildings on the Decommissioning Site Trawsfynydd. On the whole, therefore,,the impact of the developments on the historic parks and gardens was considered as part of the decision making process, and none of them was considered to have an adverse effect on the historic park or its setting. Despite this, there will be a need to ensure that Strategic Policy Ff is operated as intended, abd there is a need for officers to receive training.

Action	Training needed. Strategic Policy Ff is not being implemented as
	intended and officer training is needed. Officer training has been
	arranged with Development Control Officers, along with a review of
	the application verification process to prevent a further incident.

MF18 +19

Objective	To understand, value, protect and enhance the area's historic environment including archaeological remains and historic landscapes and to promote development that enhances Snowdonia's built heritage and townscape. To protect and enhance the natural beauty of the National Park's landscape by ensuring that development meets good sustainable design standards and respects the 'Special Qualities' of the area and the purposes of the National Park.				
Key Policies Strategic Policy Ff: H (Ff)			Related Policies Development Policy 6: Sustainable Design and Materials Development Policy 7: Listed and Traditional Buildings Development Policy 8: Protection of Non Designated Sites Development Policy 9: Conversion and change of use of rural buildings		
Indicator	Target	Outcome		Trigger Point	
Number of Scheduled Ancient Monuments at risk. Monitor planning applications which may have an impact on a Scheduled Ancient Monument	To reduce the	AMR No 1:	None were considered to have an adverse effect on Scheduled Ancient Monuments.		
		AMR No 2:	None were considered to have an		

	adverse effect on Scheduled Ancient Monuments.	
AMR No 3:	None were considered to have an adverse effect on Scheduled Ancient Monuments.	
AMR No 4:	None were considered to have an adverse effect on Scheduled Ancient Monuments.	

Analysis

A record of SAM at risk is maintained by CADW, this information can be viewed within SA Objective 10(b) of the Sustainability Appraisal Monitoring Framework. Within a 100m SAM buffer zone, there were 13 planning applications approved, none of which for new developments, only minor developments to existing developments that were approved during this monitoring period, such as alterations, conversions and change of use. There was one application for a change of use of land to create 11 car parking spaces in Abergwyngregyn. Any potential impact on SAM was considered as part of the decision-making process.

Action	Continue	Monitoring:	Development	plan	policies	are	being
	implemen	ted effectively	'.				

MF20

Objective	To understand, value, protect and enhance the area's historic environment including archaeological remains and historic landscapes and to promote development that enhances Snowdonia's built heritage and townscape. To protect and enhance the natural beauty of the National Park's
	landscape by ensuring that development meets good sustainable design standards and respects the 'Special Qualities' of the area and the purposes of the National Park.
Key Policies	Related Policies

Strategic Policy Ff: Historic Environment (Ff)		Materials				
		Development Policy 7: Listed and Traditional Buildings				
		Development Policy 8: Protection of Non Designated Sites				
	Developmer of use of rur		rsion and change			
Indicator	Target	Outcome	Trigger Point			
Number of	All development	AMR No 1:	Delayed	1 development		
archaeological sites,	proposals	AMR No 2:	Delayed	failing to		
Scheduled Ancient		AMR No 3:	Delayed	preserve or		
Monuments and		AMR No 4:		enhance for 3		
Conservation Areas				consecutive		
preserved or enhanced by				years or 3		
enhanced by development				developments failing to		
proposals				preserve or		
proposals				enhance in 1		
				year (needs to		
				link to CA		
				Assessments		
				and		
				Management		
				Plans as above)		

Analysis

As the Conservation Area assessments and management plans have not yet been completed, it is difficult to determine if conservation areas have been improved by development proposals. However, preserving and enhancing conservation areas has been considered as part of the decision-making process. Due to the Dolgellau Townscape Heritage Project, many enhancements have been made to the Conservation Area. See 'Case Studies' section for further information. In addition there was action as part of the Conservation Areas Project in the form of four drop-in events across the National Park with experts in the field of Building Conservation promoting the project and promoting information about different suitable and sustainable methods of improving the energy efficiency of traditional buildings within Conservation Areas. In addition, a grant scheme was available to assist with energy efficiency improvements and / or thermal upgrades of public, community and commercial properties within designated Conservation Areas of the National Park, such as Churches / Chapels, Community Halls, Libraries, Community Pubs, and Village Shops. The closing date for the submission of tenders was 3 March 2023 and a decision was made on the successful application.

Action Continue Monitoring: Development plan policies are being implemented effectively.

MF21

Objective	To understand, value, protect and enhance the area's historic						
	environment including archaeological remains and historic						
	landscapes and to promote development that enhances						
	Snowdonia's built heritage and townscape.						

To protect and enhance the natural beauty of the National Park's landscape by ensuring that development meets good sustainable design standards and respects the 'Special Qualities' of the area and the purposes of the National Park.

Key Policies

Strategic Policy Ff: Historic Environment (Ff)

Related Policies

Development Policy 6: Sustainable Design and Materials

Development Policy 7: Listed and Traditional Buildings

Development Policy 8: Protection of Non Designated Sites

Development Policy 9: Conversion and change of use of rural buildings

Indicator	Target	Outcome		Trigger Point
Monitor planning	No unacceptable	AMR No 1:	Preparation	
applications coming	impact on the		underway	
forward within the	designations and	AMR No 2:	Preparation	
World Heritage Site	candidate		underway	
or essential setting	designations	AMR No 3:	None were	
and Candidate World			considered to	
Heritage Site			have an	
			unacceptable	
			impact on the	
			designations.	
		AMR No 4:	None were	
			considered to	
			have an	
			unacceptable	
			impact on the	
			designations.	

Analysis

Since July 2021, the previously designated Candidate World Heritage Site, The Slate Landscape of Northwest Wales, has been awarded the status of designated World Heritage Site. This means that there are now two World Heritage Sites within Snowdonia National Park.

Castles and Town Walls of King Edward in Gwynedd World Heritage Site - Harlech Castle

13 applications were permitted within the World Heritage Sites Essential Setting. 11 of these applications were all for minor developments or householder developments, such as external alterations, the erection of extensions, and one for the demolition of an existing training tower and the construction of a steel frame training tower in its place with associated lighting at a Fire Station. Two new developments were permitted within the essential setting of the World Heritage Site. One involved installing three glamping pods in the rear beer garden and using an old cellar/storage building to provide toilet and shower facilities at Harlech Hotel. The second was for the construction of a new car park, raised terrace, stairs and retaining wall. These applications are considered to not have an unacceptable impact on the designation.

The Slate Landscape of North West Wales World Heritage Site

5 applications were permitted within the North West Wales Slate Landscape World Heritage Site. These applications were all for minor works such as two advertising permissions, the installation of skylights, and two applications for single storey extensions. These applications were considered to not have an unacceptable impact on the designation.

9 pre-applications were also submitted for development within the Slate Landscape World Heritage Site boundary, all for minor development.

Action	Continue to Monitor: Development plan policies are being implemented
	effectively.

Further research and considerations to inform an amendment of the Eryri LDP

- 4.5 None of the monitoring indicators' trigger points in this Chapter have been activated therefore we can assume that the policies are being implemented successfully. It is considered that there are not any major implications for the amendment of the LDP in this section.
- 4.6 Nevertheless, as reported in the last Monitoring Report 2021-2022, there was an appeal regarding a specific development within the National Park, where Development Policy 7 of the LDP, the Traditional Buildings Register and the criteria to include a building on the register was questioned by the Inspector.
- 4.7 Development Policy 7 includes criteria for the development and protection and enhancement of Traditional Buildings as well as Listed Buildings, with further specific criteria for Listed Buildings. This is because the buildings which are now considered and noted as 'traditional buildings' on the register were, historically, listed as Grade III Listed Buildings on the grading recognised by law, prior to the grading being revised to only include and recognise Grade I, Grade II*, Grade II Listed Buildings through the Planning (Listed Buildings and Conservation Areas) Act 1990. By this Act, Listed Building Consent is required for all works of demolition, alterations or extension to a listed building that affects its character as a building of special architectural or historic interest. This is not required for buildings on the Traditional Building Register, outside of a Conservation Area and/or an Article 4 Designation. Notwithstanding, as stated within paragraphs 4.20-4.22 of the LDP, the character of Snowdonia owes much to its Listed Buildings and the rich tradition of construction styles and variety of materials which reflect and characterise the local architectural vernacular. Whilst not achieving the 'special' status of Listed Buildings these traditional buildings still require protection from inappropriate change. Traditional Buildings are of significance as they contribute to the local architectural character and traditions of the area. As the list is not definitive, additional properties may be added to it periodically. Therefore, any proposal which is of scale, design, or relies upon materials that are considered inappropriate will not be permitted.
- 4.8 The appeal concerned a conversion of an outbuilding from a former bunkhouse/annex store to one room annex accommodation. The application was originally refused by the Authority due to findings that it would contravene Development Policy 7. Through the appeal process, this decision was overturned by the Inspector, finding that the works would not be inappropriate and would therefore not contravene with Development Policy 7, stating that "...it is not reasonable to apply the same tests to the minor outbuilding of a much altered, traditional building as would be applied to a listed building." (Appeal Ref: APP/H954/A/21/3280822). Although identified as a 'Traditional Building' on the Register, alterations to the building had occurred outside of Planning Control, leading to the conclusion by the Inspector that it is not practical to place the same protection on traditional buildings that have changed dramatically, as on listed buildings. In amending the LDP, it will therefore be necessary to consider this case regarding Development Policy 7: Listed and Traditional Buildings.
- 4.9 Considering the findings of the Annual Monitoring Reports since the adoption of the Local Development Plan 2016-2031, there are no major implications for amending the LDP in this section, as the policies in this chapter have been implemented successfully.

Conservation Areas fit for the Twenty-First Century









The Authority has embarked on a new project to manage Snowdonia's 14 Conservation Areas. Funded by the Welsh Government's Sustainable Landscapes, Sustainable Places fund, the project, led by Chambers Conservation, will ensure that sustainable conservation can improve the Conservation Areas for the future. The first phase of this project between October 2021 and March 2022 involves working with local communities and Conservation Area interest groups to develop Appraisals and Management Plans for the designated areas. These plans will include a statement of significance and an action plan to sustainably protect and improve the areas, with particular emphasis on making them more energy efficient. The Authority is committed to ensuring that Conservation Areas are protected from inappropriate developments and where possible, that the area and setting are enhanced. However, two of the major challenges facing our Conservation Areas today are the Climate Change Agenda and the lack of understanding of the operation and significance of the buildings within these designated areas.

Regarding the Climate Change Agenda, much of the building stock in these Conservation Areas are traditional buildings that are identified as not being very energy efficient. Energy efficiency can be further limited by the additional planning regulatory requirements relating to home improvements such as solar panels and double glazing. These additional restrictions can lead to confusion among property owners about improving property efficiency, which can lead to no action or inappropriate actions being taken. It can also lead to inconsistent advice from officers. On occasion, local builders can also make inappropriate improvements to homes which can have an adverse effect on the Conservation Areas but can also make a building more inefficient. Conservation Area Appraisals are the foundation for positive management of these areas to ensure appropriate as well as sustainable development. The Appraisals will define what is important about the areas but also, through analysis, begin to identify where there are issues, opportunities and other factors. The subsequent Management Plans will provide a framework to manage the Conservation Areas effectively, improving and protecting their special character in a positive and proactive way, and providing effective guidance to those who live, work, invest in the areas and manage them.

Update 2022/2023

The individual Conservation Area Evaluations and Management Plan documents were subject to public consultation between 30 October and 11 November 2022. A number of comments were received from a number of respondents. The intention is to check the changes with the relevant Community Councils before presenting the documents to the Members for final adoption in the Planning and Access Committee. Other work that has taken place as a result of this work during Spring 2023 is four drop-in events across the National Park with experts in the field of Building Conservation promoting the project and promoting information about different suitable and sustainable methods of improvement energy efficiency in traditional buildings within Conservation Areas. In addition, a grant scheme was available to assist with energy efficiency improvements and / or thermal upgrades of public, community and commercial properties within designated Conservation Areas of the National Park, such as Churches / Chapels, Community Halls, Libraries, Community Pubs, and Village Shops. The closing date for the submission of tenders was 3 March 2023 and a decision was made on the successful application.

The Carneddau Landscape Partnership Scheme



The Carneddau Landscape Partnership has developed a scheme that will help promote a positive future for the Carneddau by increasing understanding and enjoyment of its history, cultural traditions and wildlife. It will conserve the area's heritage by promoting sustainable farming that protects rare habitats, species and archaeological remains, and by recording place names and memories. A £1.7 million grant from the National Heritage Lottery Fund will help deliver the scheme, worth over £4 million, over the next 5 years.

Projects within the scheme include:

- 1. Cylchdaith y Carneddau Circular Tour: Establish a multi-day tour on existing Rights of Way, access improvements, promotion and creating digital and printed interpretation resources.
- 2. Grazed Uplands: Ffridd and mountain fringe improvements, conservation for and recording of chough and gorse and bracken clearance from archaeological sites.
- 3. Landscape of Neolithic Axes: Public archaeology exploring 6,000 year old stone quarries and the beautiful axes that were traded and exchanged over long distances across Britain.
- 4. LiDAR Citizen Science: Discovering and mapping archaeology, peatlands and landscape features using a new 3D aerial laser scan of the entire Carneddau landscape.
- 5. Meadows: Restoring upland meadows which are important feeding grounds for rare birds including the twite. Establishing and supporting flower rich valley-side meadows to increase biodiversity and help pollinators.
- 6. The Water Cycle: Peat and Rivers: Improving riverside corridors, removing invasive Himalayan Balsam, repairing peatland, raising awareness of the environmental importance of peatland, lake and river habitats and analysing ancient pollen in peat to understand landscape change.
- 7. Trees and Woodland: Planting trees in specific areas to improve the connectivity of habitats and biodiversity and recording ancient trees, establishing small nurseries to plant local trees and remove evasive Rhododendron.
- 8. Skylines: Promote awareness of the distinctive high summits and ridges and knowledge of their special heritage and wildlife including bronze age burial cairns and ancient arctic and alpine plant habitats.
- 9. Carneddau Voices and Place Names: A research and oral history project which will share stories, memories and experiences of life and husbandry in the Carneddau as well as information about farming communities and how those have shaped the Carneddau we know today.

Dolgellau Townscape Heritage Project

One of the most prominent features of the town of Dolgellau is its tall buildings of gray dolerite stone and slate, and its web of narrow streets which have evolved and developed accidentally over four centuries. 180 of the town's buildings are listed, and many of the town's historic buildings, mainly commercial, have fallen into disrepair, with some having been empty or partially empty for years.

In order to help regenerate the town, the Dolgellau Townscape Heritage project was established in 2009, which is a partnership between the Snowdonia National Park Authority, the Heritage Lottery Fund, Cadw and Gwynedd Council. The initiative offers grants to eligible property owners towards repairing buildings, restoring the loss of architectural features and bringing vacant floors back into economic use. Another aim of the initiative is to promote awareness of the town's heritage and encourage residents and visitors to take a greater part in their cultural heritage.

Update 2022/2023.

The restoration work to the Victoria Buildings has been completed and has been very well received by the community. The external works have contributed to a noticeable improvement to the streetscape and have improved Upper Smithfield Street and the southern end of Eldon Square.

External work to 4 Eldon Row will start soon.

The essential restoration and repair work to Tŷ Newyddion, the former Wilkins newsagent (priority building) is on site and progressing well.

A number of awareness raising projects relating to Dolgellau's wool and tannery industries have been completed or are underway. These projects have had strong community engagement with local schools and local craft and history groups, where works of art have been created. These artworks will be on permanent display in the Free Reading Room in the near future, making them accessible to all.

Two former woolen mill sites on the river Aran have been surveyed by an archaeologist with the help of Grŵp yr Aran. The archaeological reports relating to the findings will be uploaded on the Authority's website.

A book on the wool and tannery industries is being written. The book should be completed in early September. Income from the sale of the books will be used to further raise awareness of the industries through other projects.

An interpretation board and a new frame relating to two footpaths along the Aran river and including the sites of the old woollen mills will be produced and located near the entrance to the Marian car park.

The overall completion date for the project is 31 December 2023.

5 PROMOTING HEALTHY AND SUSTAINABLE COMMUNITIES

This section delivers a response to the following objectives:

Support appropriate development which meets the housing needs of the local community, having special regard to affordable housing for local people.

Support the appropriate provision and retention of key community facilities and services throughout the area.

Encourage community recreational facilities where they meet local needs and do not conflict with the 'Special Qualities' of the Park.

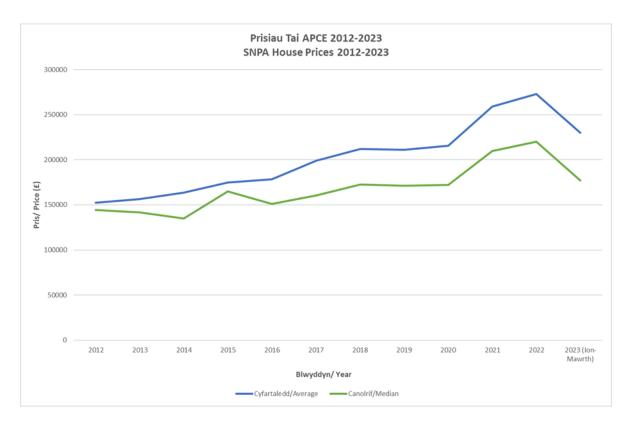
Promote measures to encourage development that supports the vibrancy of the Welsh language and to protect communities from developments that are insensitive to impact on the Welsh language.

Overall Housing Market

House Prices and Sales.

Snowdonia National Park Authority receives data on house sales from the Land Registry; the data is in the form of all individual transactions within the Park boundary. The average house price in 2020 was £215,524, up from £210,260 in 2019; an increase of 2.5%. The mean average house price for 2021 rose further to £259,096. In 2022 it increased again to £272,294. For the first three months of 2023, this dropped significantly to £230,159. The median house price reduces the skewing effect of the highest and lowest value purchases. The median house price value has been increasing since 2014 (with a dip in 2016), reaching £172,000 in 2020. It increased substantially in 2021 to £210,000. In 2022, a further increase was seen to £220,000. For the first three months of 2022, this fell to £177,000. The dramatic increase in house prices impacts the ability of local people to purchase properties in their own community. Graph 1, below, demonstrates the median house changes since 2009. The figure for 2023 is only for the January to March period. It will be necessary to see if the reduction in prices at the beginning of 2023 continues throughout the rest of the year.





- 5.2 In terms of the number of annual sales; it fell between 2018, and 2020, from 491 to 346. During 2021 it rose to 446.
- 5.3 Reasons for the price increases:
 - Covid-19 pandemic has led to an increase in homeworking and opportunities to live further away from the workplace. The quality of life and landscape offered by the National Park attracts those who wish to have a more balanced life when working from home which increases the demand on the local housing market.
 - Brexit and Covid-19 pandemic made holidaying outside the UK difficult, increasing tourism levels within the UK. This led to more houses being bought as second homes or holiday rentals. Areas such as National Parks in particular are under pressure and the increase in competition for houses for sale may be leading to price increases. Whilst 'staycations' were more pronounced during the 20-21 seasons, these factors may still be having an impact, as covid-19 levels continue to fluctuate, and the cost of living crisis discourages holidaying abroad.
 - House prices were seen falling at the beginning of 2023 in Eryri and across Wales.
 It is believed that this was a result of the UK Government budget in October 2022, rising interest rates, and difficulties in obtaining mortgages.

Second homes / self-catering holiday accommodation: Consultations and Regulatory changes

The levels of second home ownership and the increase in short-term self-catering accommodation have been a very prominent issue since the first lockdown ended. The effects of the pandemic and Brexit have accelerated current trends. The increase in second homes and short-term self-catering accommodation is linked to economic, environmental and cultural impacts on the sustainability of communities and is a major concern for the communities of Eryri. Until the 20th of October 2022, changing the use of an existing house to a second home or holiday accommodation was not considered as development under the Planning Act, so their change of use was outside the scope of the Planning system, and the LDPE. 2016-2031 does not include relevant policies.

The Welsh Government announced a package of measures in July 2022 to tackle the issue of second homes and short-term self-catering accommodation in Wales. These included a land use planning element that could affect the National Park Authority. This includes a legislative change that enables a Local Planning Authority to try to manage second homes and short-term self-catering accommodation in its area. It follows a consultation on the matter in November 2021, for which the National Park Authority supported the principle but also drew attention to some issues relating to practicality and the burden of resources.

From October 20th, 2022, the *Town and Country Planning (Classes of Use) Order* 1987 (UCO) was amended to create new use classes for:

'Dwellings, used as a main or sole residence' (Class C3),

'Dwellings, otherwise used as a sole or main residence' (Class C4), and:

'Class C6' short term letting.

Previously there was no difference between these uses within the Use Class Order - and they would all have been considered under one Class C3.

The *Town and Country Planning (General Permitted Development) Order 1995* has also been amended to allow changes between the above 3 uses. Permitted Development (ie no planning application required) is to change between the 3 new uses – C3, C5 and C6. Crucially, these 'permitted development' rights can be disqualified within a particular area by what is known as an Article 4 Direction from a Local Planning Authority on the basis of strong local evidence.

As stated in the **Minister's letter to LPAs dated 28 September 2022** complementary changes have also been made to section 4.2 of Planning Policy Wales (PPW). These policy changes make it clear, where relevant, that the prevalence of second homes and short-term lettings in a local area must be considered when considering housing requirements and policy approaches in Local Development Plans (LDPs). The amendments to Planning Policy Wales make it clear that when a local planning authority issues an Article 4 Direction, it should reinforce its actions by requiring conditions to be placed on all new dwellings that restrict their use to Class C3 where such a condition would satisfy the relevant tests. Local authorities should also allocate sites in LDPs restricted to C3 use, including local market housing, in areas where they seek to manage second homes and short-term lettings.

Local Government and Housing Committee Inquiry into Second Homes³

The Senedd's Local Government and Housing Committee held a formal inquiry focusing on second homes. The terms of reference for the inquiry were to examine the recommendations made by Dr Simon Brooks in his report, and to evaluate the evidence base for policy change in this area and to identify any gaps in knowledge and data. The Planning Policy section submitted a detailed consultation response. The Committee published its report on 23 June 2022. The report contained 15 recommendations, supporting regulatory changes and further research and monitoring, including via the Dwyfor pilot project.

Welsh Language Communities Plan⁴

The Welsh Language Communities Housing Scheme was published in October 2022. It offers support to Welsh-speaking communities that have a high concentration of second homes. The Welsh Language Communities Housing Scheme includes actions for the following:

The Economy, Housing and the Welsh language

Community-led social enterprises and co-operatives

Co-operative and community-led housing

Steering group of property agencies and stakeholders

Local housing campaign - Fair Opportunity Scheme

Welsh Communities Commission

Cultural Ambassadors

Welsh place names.

The Welsh Language Communities Commission was established by the Welsh Government in August 2022 with the aim of making recommendations in order to strengthen Welsh communities. The Commission's final recommendations will be published in the form of a report by August 2024. The commission will lead a socio-linguistic analysis of the health of the language in our communities. It will develop a model to give evidence to local authorities on the vitality of the language in the communities they serve.

.

³ https://business.senedd.wales/mglssueHistoryHome.aspx?IId=38211

⁴ https://gov.wales/welsh-language-communities-housing-plan

Dwyfor Pilot⁵

5.4 The Welsh Government have established a pilot in the Dwyfor area to trial and monitor new initiatives to address the second homes issue and affordability. Part of Dwyfor falls within the National Park (Beddgelert, Garndolbenmaen), and ENPA are involved as partners. The radical package of measures includes giving local authorities the ability to introduce higher council tax premiums on second homes and long-term empty properties; changes to the set thresholds for placing holiday accommodation on the non-domestic rate list; innovative changes to the planning framework and housing scheme for Welsh communities. The pilot will assist in gathering evidence that would be required for an Article 4 direction, which if adopted, will mean planning permission will be needed to change between the new use classes for dwellings.

Land Transaction Tax

- 5.5 Those looking to buy second homes or buy-to-let properties in Wales have to pay at least an extra 4% in Land Transaction Tax (LTT) on top of that payable for their band. This higher rate is activated when a house is sold to someone already owning another property, which in addition to holiday homes can also include those buying houses to rent them out and also someone still trying to sell their original home. Therefore, it is possible to use the information to provide an indication of the number of dwellings being bought as second homes or as holiday lets, though given the various circumstances where it applies, caution is required. In 2021, following an application from the Snowdonia National Park Policy Section, the Welsh Revenue Authority have released this data specifically to Wales's three National Parks. ⁶
- 5.6 The table below shows the total number of residential transactions annually (this number may include transactions of chalet, statics etc at holiday parks), and the number paying the higher rate. The number of transactions, and those paying higher rates, over 2022-23, has increased to its highest level yet. The data for 22-23 has not yet been released.

Residential Land Authority	Transaction Tax st	atistics for Snowdo	onia National Park
	Residential transactions	Paying higher rate	Percentage paying higher rate
2018-19	590	240	41%
2019-20	530	230	43%
2020-21	520	220	42%
2021-22	670	280	42%

5.7 The percentage for Snowdonia National Park of around 42% is comparable to 35% for the area of Gwynedd outside the National Park, and 27 % for the area of Conwy outside the National Park.

Council Tax data

5.8 Council tax data shows the number of properties paying the second homes council tax premium. The number of self-catering properties paying non-domestic business rates is also shown. If both datasets are combined, the percentages for each community council

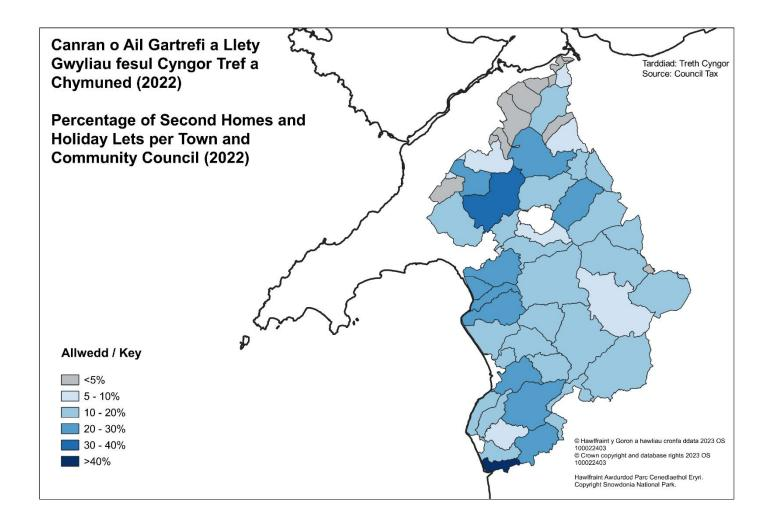
⁵ https://gov.wales/next-steps-confirmed-tackle-impact-second-home-ownership-wales-communities

⁶ https://statscymru.llyw.cymru/Catalogue/Taxes-devolved-to-Wales/Land-Transaction-

Tax/Geographic-data/residentiallandtransactiontaxstatistics-by-measure-nationalpark

are shown on the thematic map below. Band 'A' has not been included, as some communities have high numbers due to static and chalet parks with occupancy restrictions in place. Some community council areas include land outside the National Park boundary. In Gwynedd, in 2022, the communities with the highest percentages are Aberdyfi, (45%), Beddgelert (33%), Pennal (30%), Llanfihangel y Pennant (25%), Llanfair (29%). Looking at the trends from 2020 to 2022, within Gwynedd there is not a significant increase in the overall numbers. In several communities however, there is a clear trend of a reduction in second homes, and a similar corresponding increase in the number of homes paying non-domestic rates. This may reflect owners choosing to offer their second homes as short-term holiday accommodation, in order to qualify for rates relief and avoid paying Council Tax.

- 5.9 The 2022 data for the Conwy Council area does not show any significant change in the numbers of second homes and self catering units. When comparing with 2020 data, small increases and decreases are seen within communities. The communities with the highest combined percentage are Bro Machno (26%), Capel Curig (21%), and Betws y Coed (19%).
- 5.10 Gwynedd Council's introduction of a 150% premium on second homes seems to have driven more to 'flip' properties from second homes to self catering business paying non-domestic rates.
- 5.11 The Welsh Government's raising of the threshold of the number of days a home can be let out as short-term holiday accommodation to qualify as non-domestic, may well have further impacts on the numbers, along with raises in the council tax premium for second homes (up to a maximum of 300%). Along with a potential requirement for planning permission, one potential consequence could be a decrease in second homes which could lead to more moving to the area to live on a permanent basis, which will have an impact on communities.
- 5.12 The table in Appendix 4 shows the Council Tax data for community council areas within the National Park for both Gwynedd and Conwy, including the areas that are partly within the Park area.



5.13 The use of properties used as 'Airbnb' accommodation is believed to have increased significantly in recent years. These properties do not always fall within regulatory remits; therefore, the true number may not be known, and may be significant. A survey by Cyngor Gwynedd in 2019 found that within the Dwyfor and Meirionydd areas, there has been a significant increase in the number of self-catering and Airbnb accommodation⁷. Accurate data on these numbers would assist in formulating policies and ENPA will continue to work with partners to explore means of achieving this. A proposed statutory licence scheme for holiday accommodation may be some years away from being introduced.

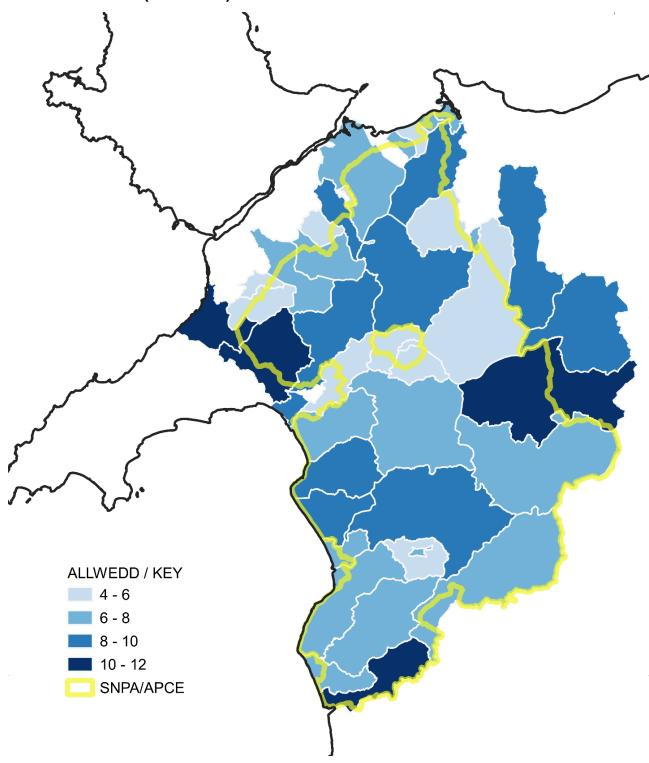
Income

5.14 The relationship between income and house price is of key importance in providing a picture of housing affordability in the National Park. Income information is available from CACI household income data. Local incomes in the National Park are generally low and opportunities for higher paid employment limited. The area's low average income level means that a large proportion of Snowdonia's population are unable to afford homes for sale in the local housing market. Middle-income earners are also finding their ability to buy a house on the open markets compromised by external demand.

⁷ https://www.visitsnowdonia.info/sites/default/files/2020-06/Gwynedd%20Bedstock%20Survey%202018 19 S 05062020.pdf

5.15 The map below shows the 2022 median house price to median income ratios for wards within or partly within the National Park (wards which lie partly with the Park contains data from outside of the Authority area). Mortgage lenders will typically lend a household three and a half times their household income. Every ward within the National Park has a ratio of 4 or more. Of 43 wards, 32 have a ratio of 6 or more (74%). A significant number of would be first time buyers are therefore priced out of the housing market.

Median house price to median income ratios for wards within or partly within the National Park (2022 data)*



Housing Development within the National Park

- 5.16 There are no regional house builders active in the market and therefore there is very limited speculative building of open market and affordable housing in the National Park The housing market in the National Park is localised in nature, relying on small local builders and self-build projects on small sites. The uncertainty over borrowing in recent years could dissuade developers, small builders, and self build projects from proceeding with plans to invest or seek consent and construct houses, which may currently impact the rate of housing development. With numbers higher last year, and low this year, it does not appear that the pandemic has had a clear or significant impact upon new housing development within the National Park. It is considered that the pandemic's impact has fallen mostly on the existing housing stock as previously discussed in paras
- 5.17 A further factor that has become more prominent since 2021/2022 is the increase in the cost of building materials. Figures released by the Department for Business, Energy and Industrial Strategy show that on an UK level, the materials price index for 'All Work' increased by 25.2% in April 2022 compared to the same month the previous year. Construction material prices for new housing increased 22.5% over 2021/2022 and they remain high in 2023. Much of this can be attributed to global supply chain disruption, and there has been a shortage of workers within the construction industry with the effects of Brexit and COVID contributing to this. The low number of completions during the recent years of the AMR can be attributed to these factors. These factors may also be discouraging developers from submitting planning applications for dwellings. Increasing inflation, the cost of borrowing, the cost of living crisis, will all contribute towards lower levels of housing development.
- 5.18 The development of affordable housing by housing associations is also facing barriers. Through discussions with housing associations who operate within Snowdonia National Park, we are aware that it is increasingly difficult to make schemes stack up financially, especially small schemes in rural areas. They are finding it difficult to obtain building contractors to build small schemes and costs are higher with a lower profit margin. Increasing build costs exacerbates the problem. Schemes in smaller settlements are also more challenging to establish the need, especially for intermediate housing.

Affordable Housing Need

- 5.19 Local Housing Authorities are responsible for producing and updating Local Housing Market Assessment (LHMA) in partnership with planning authorities and other stakeholders. Gwynedd Council have updated their LHMA for the period (2018-2023). Gwynedd LHMA (2018-2023) has identified an annual housing need figure of 707 for the Gwynedd area. Using a pro rata split of 19% for the part of Gwynedd area within the National Park boundary, gives an annual need of 134 and a total of 670 units over the 5 year LHMA period.
- 5.20 Conwy have released an interim LHMA intended to update the last Local Housing Market Assessment published in 2018. It is an interim document pending the next Assessment which will follow new guidance developed by the Welsh Government. The LHMA identifies a total of 1,145 additional affordable homes over the period 2022-2027 (229 units per year) for the whole of Conwy County. On a pro rata split of 4% for the part of Conwy area within the National Park boundary this equates to a total of 46 units over the 5-year period, an annual need of 9 units for the area of Conwy which falls within the National Park. There is little change in these figures from the previous LHMA for 2018-23.
- 5.21 Notable headlines from The Conwy LHMA include:

- The market analysis indicates that 46.7% of first time buyers and newly forming households are priced out of the market, both to rent and to buy. Industry-accepted definitions of affordable housing costs suggest that spending more than 30% of household income on housing costs is unsustainable.
- The assessment indicates that 31.5% of new households could only afford social housing rents and only 15.2% are able to afford low-cost home ownership (intermediate) schemes
- Conwy County has a relatively low level of social housing stock in Wales, so many lower income households must rely on the private sector.
- The proportion of private rented properties has stabilised at around 17% of dwellings. For new households, renting from a private landlord is expensive.
 Fewer than 2% of newly marketed private lets in Conwy are let at, or below, the Local Housing Allowance for their size.
- Housing benefit support in the private sector is frozen, shortfalls between housing benefits and rent mean householders must find rent money from already tight budgets. Low-income young single householders have very few options.
- Property owners are considering options as house prices and short-term letting offer attractive alternatives.
- The loss of dwellings to non-residential uses will negatively impact overall supply. Policies to control the loss could bring the overall level of unmet demand for housing down. Consideration ought to be given to policies to preserve residential accommodation and resist losses to holiday lets.
- 5.22 The new guidance⁸ advises that where national park boundaries intersect local authority boundaries, practitioners may find it helpful to construct HMAs in a way that allows housing need data to be extracted for the National Park. It is suggested that National Parks utilise the estimates of additional housing need and demand set out within the local authority's LHMA to develop a concise analytical report.. Soon, Gwynedd and Conwy will have started on the work of updating their LHMA which will be an important part of the evidence base for a review of the Eryri LDP in the future. The Welsh Government has introduced a new methodology for the production of the LHMA.
- 5.23 The Authority will continue to work closely with Gwynedd and Conwy and use the findings of the LHMAs to help inform the type of dwellings required in terms of size and tenure mix. In addition, the Local Authorities of North Wales and housing associations have set up an intermediate housing register (Tai Teg) which is coordinated by Grŵp Cynefin housing association. This register provides specific information about intermediate housing needs across the whole of north Wales and it is possible to break down the information by settlement to provide an accurate figure of intermediate housing need within settlements across the National Park.

Rental Properties

5.24 As stated above, the availability of rental homes is becoming increasingly difficult. Rental properties are being switched to holiday accommodation, which can be more profitable for the owner. Rents are increasing, along with inflation and the cost of living. Wages and benefits are stagnant. This provides a strong reason to control the loss of residential

⁸ https://gov.wales/sites/default/files/publications/2022-03/local-housing-market-assessment-guidance-2022_0.pdf

properties to holiday uses, which may be possible with future planning policy and legislation change.

Population and Household Projections

- 5.25 The national 2018 based household projections for the National Park were published in May 2021. These projections estimate that between 2018 and 2028 the population of the Park will decrease by 1.92% which is a total of 480. During the same period the households in Snowdonia is projected to increase by 40 units (0.3%), a very modest increase within a 10 year period. It is projected that the number of one-person households will increase and continue to be the most common household type, accounting for 41.7% of all households in 2028. The number of all other broad household types are projected to decrease over the period, with larger household types projected to see a more marked percentage decrease. It is projected that the number of households with children will decrease from nearly 2,450 households to just under 2,160 households (a decrease of 4.2%), making up 17.8% of all households by 2028. A falling population and slower new household formation rates will reduce the need for more houses.
- 5.26 As these projections show a very small increase in the number of households in Snowdonia, and therefore a very small increase in the number of dwellings required it suggests a need to consider a lower housing requirement and provision figure which may be more suitable in a future amendment of the Eryri LDP.

Review of Section 106 Agreements

5.27 The Authority is aware that in the current economic climate lenders are taking a more cautious view towards self-build mortgages in general and to properties that are subject to restrictions such as section 106 agreements. In line with the requirements of lenders the Authority has in recent years sought to amend its Section 106 Agreements in line with the work carried out nationally with the Welsh Local Government Association and the Council of Mortgage Lenders. Despite making 106 agreements more flexible to lenders, they continue to be risk averse in lending to first time buyers especially for affordable local needs housing and especially on self-build projects. The Authority considers there are no further amendments possible to 106 agreements without compromising LDP policies. Copies of standard 106 agreements have been made available on the website for applicants to discuss at an early stage with lenders and with the Authority if necessary. In addition to this the Authority has also amended, where requested by developers, S106 agreements to allow for shared equity schemes on houses. This allows greater flexibility on who can buy the properties once they are developed. The Authority has in conjunction with Cyngor Gwynedd and Tai Teg, sent a briefing note to advise Mortgage Brokers/Financial Advisors of the availability of mortgages for affordable housing sites with Section 106 Agreements. Two lenders in particular are more favourable to providing mortgages. It is hoped the note will raise awareness and assist brokers in finding mortgages for affordable dwellings with Section 106 agreements.

Progress on Allocated sites update

5.28 Information provided for the allocated sites has been inputted into Appendix 3 which is a schedule on the development progress of allocated housing sites in the LDP. The Authority contacts site owners of allocated and large sites annually to ascertain progress on sites and receive their input of when they will be delivered.

TAN 20 – Planning and the Welsh Language

5.29 The Welsh Government published revised TAN 20 in October 2017. Development Policy 18: The Welsh Language and the Social and Cultural Fabric of Communities requires a Community and Linguistic Statement to be submitted for developments of certain size and type. The current SPG on the Welsh Language was adopted in 2011. A draft SPG has been revised and consulted upon and is expected to be adopted Summer 2021. A language impact assessment was undertaken when preparing the ELDP 2016-2031 which informed the strategy and the policies within the Plan. The Welsh Government has set an ambition to see the number of people able to enjoy speaking and using Welsh reach 1 million by 2050. To deliver on this aim to secure the vitality of the language for future generations the revised LDP must continue to support, promote and enhance the Welsh language as a viable community language by ensuring that there are sufficient and proportionate employment and housing opportunities to sustain the local communities.

Empty Homes

- 5.30 Apart from building new affordable housing units there is also a relatively high level of long term empty properties in the National Park that could be brought back into use for housing purposes. Some of the affordable housing shortfall identified in the Park can be met by empty properties being brought back into use. Planning permission is not required to bring an empty home back into use, however, Snowdonia National Park Authority works in partnership with Gwynedd and Conwy Housing Authorities and Housing Associations to help bring these long-term empty properties back into permanent residential use as affordable housing for local needs
- 5.31 Gwynedd and Conwy Councils have Empty Homes Strategies and their Officers aim to facilitate the return of long-term empty properties and the conversion of other appropriate empty buildings back into permanent residential use as affordable housing for local needs. The Authority is contributing to Gwynedd and Conwy's Empty Property Enforcement Action Plans. The Welsh Government is providing training and resource support these plans. The Authority has collaborated with Conwy Council to set up a grant scheme for first time buyers who are purchasing and renovating empty properties. The Authority's commuted sums from Section106 agreements are used to fund the scheme.

Housing Trajectory 2022-2023

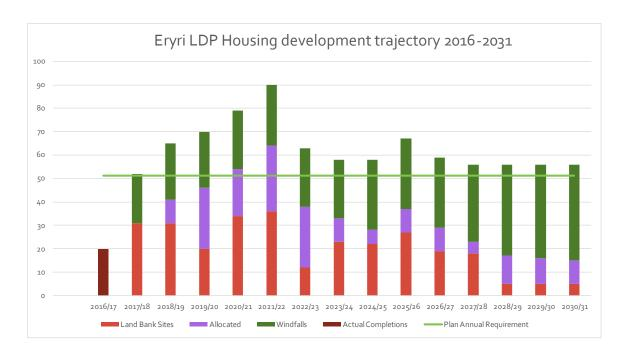
- 5.32 In accordance with the guidance, LPA's who adopted an LDP prior to the publication of the Development Plan Manual Edition 3 in March 2020 need to create a housing trajectory based on the actual completions to date, and set out the timing and phasing of sites/supply in the remaining years of the plan period. Two tables, one for allocations and one for large sites (5 or more units) are included in Appendix 4.
- 5.33 The table below reflects the actual annual completions compared against the Average Annual Housing Requirement (AAR), as set out in the adopted plan.

Table 1: Annual completions against Average Annual Housing Requirement

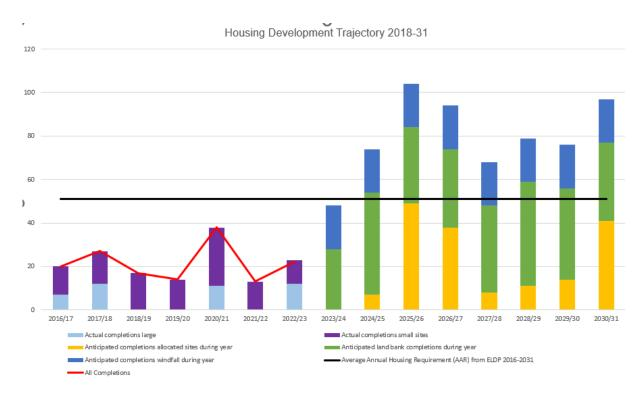
	2016/17	2017/18	2018/19	2019/20	2020/21	2021/22	2022/23	2023/24	2024/25	2025/26	2026/27	2027/28	2028/29	2029/30	2030/31
Actual completions large	7	12	0	0	11	0	12								
Actual completions small sites	13	15	17	14	27	13	11								
Anticipated completions allocated sites during year								0	7	49	38	8	11	14	41
Anticipated land bank completions during year								28	47	35	36	40	48	42	36
Anticipated completions windfall during year								20	20	20	20	20	20	20	20
Average Annual Housing Requirement (AAR) from ELDP															
2016-2031	51	51	51	51	51	51	51	51	51	51	51	51	51	51	51
All Completions	20	27	17	14	38	13	22								

5.34 The following housing trajectory graph and text shows the annual level of housing completion monitored against the average annual requirement (AAR) set out in the LDP, both in numerical and percentage terms. It also includes the total cumulative completions monitored against the cumulative average annual housing requirement set out in the plan, both in numerical and percentage terms.

Graph 1: Housing Trajectory Graph as set out in the Adopted Eryri Local Development Plan 2016 2031



Graph 2: Housing Trajectory Graph - as amended through the AMR



- 5.35 Graph 1 shows the trajectory as set out in the ELDP 2016-31; Graph 2 shows the trajectory as amended by this AMR for 2022/23. Graph 2 shows there is an annual shortfall against the AAR 'black line' in 2022/23. In this year completions are 22 units below what was anticipated (51 AAR vs 22 actual completions, 57%). The number of dwellings that have been constructed each year have been consistently below the annual average requirement (AAR) of 51 dwellings per annum for every year since 2016-17.
- 5.36 The cumulative required build rate from the start of the plan period 2016 to 31st March 2022 as set out on the 'black line' was 357 units. Actual completions 'red line' have been 151 units, representing a 206 unit shortfall in housing delivery over the plan period to date (-42%).
- 5.37 For the remaining eight-year period of the plan, the amended supply bars are the outcome of the stakeholder group and shows that supply exceeds what is left to build cumulatively and annually. Anticipated completions are higher than the AAR rate, and cumulatively would be delivering 640 units, higher than the AAR number of 408 for that period. However, given the very low completion rates and permission being granted, the development industry's activity in the National Park as well as the recently published

- household projection figures, along with other issues identified within this AMR, a lower plan requirement figure might be more suitable in any future revisions of the Eryri LDP.
- 5.38 The graph also shows that as allocations have come on stream and have gained planning permission, this element would generally increase in proportion while the site allocation element would decrease.
- 5.39 In respect of housing completions only, the plan is falling significantly short of what is intended. There has been a shortfall of cumulative housing completions against Annual Average Requirement (AAR) for 5 consecutive years. Reasons for the shortfall include a lack of large sites coming forward, both allocated and windfall and low Housing association activity. This is discussed in more detail within this AMR.
- 5.40 In the period up to the adoption of the next replacement LDP, the Authority will continue to address the shortfall in housing delivery through proactive action, including:
 - Considering proposals for new residential development on their relative planning merits on a site-by-site basis and having due regard for the need to increase the delivery of housing.
 - Work in collaboration with Gwynedd and Conwy Housing Authorities to address shortfalls and on their Housing Action Plans, including any plans to build and provide affordable housing.
 - Continue to work with RSL's to deliver housing on allocated sites and to seek new sites and opportunities to deliver affordable housing.
 - Explore co-operative and community housing by working with partners and local communities.

MF24

Objective	Support appropriate development which meets the housing needs of the local community, having special regard to affordable housing for local people.					
Key Policies Strategic Policy G: Hou Development Policy 30	Related Policies Development Policy 9: Conversion and Change of Use of Rural Buildings Development Policy 11: Affordable Housing in Exception Sites					
Indicator	Target	Outcome		Trigger Point		
Number of consents granted and new houses completed annually	To meet the requirement of 770 (average 51 units per annum) units over the Plan period (2016-2031) 2017/18 44 2018/19 57 2019/20 62 2020/21 72 2021/22 85 2022/23 56 2023/24 51 2024/25 51 2025/26 60 2026/27 52 2027/28 46 2028/29 46 2029/30 46 2030/31 45	Adoption AMR No 1: AMR No 2: AMR No 3:	14 housing units granted permission, 14 housing units completed 34 housing units granted permission, 38 housing units completed 7 housing units granted permission, 13 housing units granted permission, 13 housing units completed 15 housing units completed 15 housing units granted permission, 22 housing units completed	Below the average annual housing requirement, target over two consecutive years i.e. below 102 units over two consecutive years.		

Analysis

Conclusion:

The number of new consents and completions tends to fluctuate from year to year. Some years the number of new units granted planning permission is low while completions are higher, and vice versa. It is therefore very difficult to determine any specific trends.

External factors have impacted upon the overall economy and housing market and influenced development with the National Park. The uncertainty over Brexit over the last 6 years may have dissuaded developers from proceeding with plans to invest in housing. Factors such as Brexit and the Covid-19 pandemic have contributed to a significant increase in building material costs. High inflation, high cost of living, coupled with stagnant wages may also be discouraging developers of custom built single plots/self build plots. The current economic climate has resulted in a difficult borrowing environment for small builders and self-build projects as well as mortgages increasingly difficult to obtain which may impact the rate of development in the National Park.

Many landowners in the National Park are not incentivized to bring sites forward for development as there is not much commercial pressure to develop in the area. There is a lack of private sector interest and development in general within the National Park.

The activity of housing associations during each year has a significant impact on the overall housing figures within the National Park. During AMR year 1 and 3, there were no permissions or

completions by Housing Associations, while permissions and completions were higher in year 2. A housing association has completed a site of 9 houses in year 4, which increases the figure.

The patterns shown by this, and other targets of this AMR, demonstrates the significant role Housing Associations plays in the delivery of affordable housing units on allocated sites and in providing affordable housing within the National Park area.

Permissions and completion numbers were higher during AMR 2, being boosted by Housing Associations activity (9 permissions, 11 completions).. The Authority continues to work closely with both housing authorities and housing associations to bring appropriate sites forward for development.

A trend of low completions recognised by previous AMR's was taken into account during the revision of the ELDP. Changes were made to the housing policy which were expected to increase housing completions. New housing allocations have been proposed in sustainable locations to meet local needs over the Plan period and greater choice and flexibility of sites have been proposed to ensure a sustained delivery of new housing. The thresholds for requiring affordable housing provision were increased within settlements, e.g. Within Local Service Centres 20% affordable housing provision is required on sites of 5 dwellings or more. The previous LDP required a 50% affordable housing provision on all unallocated sites within Local Service Centres. Within service and secondary settlements, single open market dwellings on windfall sites are now acceptable. The inclusion of general market housing and affordable housing within service settlements and secondary settlements was considered the most appropriate way forward in order to balance the need to deliver affordable housing to meet local need, while enabling the release of more open market housing to stimulate the local housing market. This was also intended to increase the overall completion rate and support small builders and the local economy within the context of a designated landscape setting.

Whilst there was an increase in the second year of monitoring, the very low numbers for the 1st, 3rd and 4th years suggest the policy has not had the desired effect of increasing housing development. However, it is difficult to establish the extent of the influence of the new policy and external economic factors. The low numbers of development, particularily from the private sector, suggests it is related to the overall housing market condition and borrowing environment and that small builders are much more risk averse in the current economic climate.

Action

Permissions and Completions have been below the average annual housing requirement target for over four consecutive years.

The increasing pressures on the national and local housing market exacerbated by Covid 19 and the resulting impact on the sustainability of local communities suggests that future LDP policies should focus on achieving accessible local market housing and affordable housing

The latest household projections also suggests that a lower overall housing requirement figure may be more suitable when amending the LDP.

Provision of homes is a key element of the plan's strategy. With persistent low numbers of units coming forward and being completed, the development plan's housing figures are not being delivered. The formal review was started in March 2023 and a review report has been drafted.

Objective	Support appropriate development which meets the housing needs of the local community, having special regard to affordable housing for local people.						
Key Policies Strategic Policy G: Hous Development Policy 30:	Related Policies Development Policy 9: Conversion and Change of Use of Rural Buildings Development Policy 11: Affordable Housing i Exception Sites						
Indicator	Target	Outcome		Trigger Point			
% of consents granted and new housing completed annually in each settlement tier		Adoption AMR No 1: AMR No 2: AMR No 3: AMR No 4:	See analysis	Proportion of dwellings permitted falls below the targets for a) Local Service Centres and Service Settlements b) exceeds the targets for Secondary Settlements and Open Countryside for two consecutive years			
Analysis							

2019/2020:

Granted Permission:

Local Service Centres. 2 units = 14% Below target
Service Settlements 2 units = 14% Above target
Secondary Settlements 9 units = 64% Above target

Smaller Settlements: 0%

Open Countryside: 1 unit = 7% **Below target**

Completions:

Local Service Centres: 3 units = 21% Below target
Service Settlements: 2 units = 14% Above target
Secondary Settlements: 4 units = 29% Below target

Smaller Settlements: 0%

Open Countryside: 4 units = 36% Above target

2020/21:

Granted Permission:

Local Service Centres. 15 units = 44% Above target OK
Service Settlements 4 units = 12% Above target OK
Secondary Settlements 3 units = 9% Below target OK

Smaller Settlements: 3 units = 9% Below target

Open Countryside: 9 unit = 26% Above target OK

Completions:

Local Service Centres: 5 units = 13% Below target
Service Settlements: 13 units = 34% Above target
Secondary Settlements: 9 units = 24% Below target

Smaller Settlements: 0%

Open Countryside: 11 units = 29% Above target

2021/22

Granted Permission:

Local Service Centres. 0 units = 0% Below target
Service Settlements 1 units = 14% Above target OK
Secondary Settlements 4 units = 57% Above target OK

Smaller Settlements: 0 units = **0% Below target**

Open Countryside: 2 unit = 29% Above target OK

Completions:

Local Service Centres: 0 units = 0% **Below target**Service Settlements: 4 units = 31% **Above target OK**Secondary Settlements: 4 units = 31% **Below target**

Smaller Settlements: 0% = **Below target**

Open Countryside: 5 units = 38% Above target

2022/23

Granted Permission:

Local Service Centres. 0 units = 0% Below target
Service Settlements 1 units = 7% Below target
Secondary Settlements 5 units = 33% Below target
Smaller Settlements: 0 units = 0% Below target
Open Countryside: 9 units = 60% Above target

Completions:

Local Service Centres: 11 units = 50% Above target
Service Settlements: 1 units = 5% Below target
Secondary Settlements: 5 units = 23% Below target
The secondary Settlements: 1 unit = 5% = Below target
Upon Countryside: 4 units = 18% Above target

All planning applications granted for housing since adopting the LDP have been determined in accordance with Strategic Policy C: Spatial Development Strategy and therefore complied with the main spatial strategy outlined in the Plan.

Due to the relatively small scale development and low number of housing units within the National Park, unanticipated development on a windfall site or a large site completed within one year can result in exceeding the % target for a given settlement tier for that particular year and can have a profound impact on the % target. Given the low numbers of permissions in the National Park, a single unit represents 7% in 22/23, demonstrating that when dealing with such a low scale of completions, the percentages can be skewed significantly each year.

During 2019/20 and 21/22, no large sites were permitted or completed, thus affecting the distribution of the percentages, with the majority of the units developed being single units.

During the 202/21 monitoring period, the impact of a Housing Association being granted permission and completions was significant, resulting in higher figures for Local Service Centes and Serice Centes. The 2022/2023 period sees the highest concentration in Secondary Settlements, which does broadly follow the distribution of the targets. There are no permissions or completion in the Local Service Centres this year however a housing association site is expected to be completed in Bala next year.

During the 2022/23 monitoring period, no planning permission was granted for a large site or one from a Housing Association. With planning permission, the highest concentration seen was 60%, namely 9 single units, in the countryside, and 33% within Secondary Settlements. In terms of completed units, the highest concentration was seen in Local Service Centres, mainly as a result of the site of 9 units by a Housing Association in Y Bala.

In terms of permissions, two elements of the 'trigger point' have been 'triggered' for two consecutive years, namely permission in Local Service Centres and permission in the Open Countryside. The target for Local Service Settlements has not been reached since 2020/21. The Open Countryside target was exceeded in each of the four monitoring years.

The target for Local Service Settlements was not reached in 2022/23, but was reached in the previous three years. Permissions in Smaller Settlements have not exceeded the target in each of the four monitoring years. As a result, the target was not triggered.

The number of houses being completed is not monitored by the trigger points. In terms of the targets, the number of units completed during 2022/23 is higher than the target in Service Centres, but lower in Service Settlements. Completion levels are high in the Open Countryside, but 18% only represents 5 units. The figures show a high percentage for planning permission for houses in the countryside, with the percentage exceeding the target of 10% in every year apart from the first one, 2019/20. Looking at the planning permissions in the open countryside, it can be seen that 9 out of 28 are Rural Enterprise Houses, and in accordance with national planning policies. These are almost 30% of the houses in the countryside.

.

Given the low number of units permitted and completed, it is difficult to deduct any strong trends from this target. Minor changes in numbers, and a development by a housing association, can significantly change the distribution percentages. It is necessary to consider the value of this target, and the trigger points, as the numbers have been low.

Action	Further Investigation / Research Required: The policies of the
	development plan are not being implemented as intended and further
	investigation and / or investigation is required.

MF26

Objective	Support appropriate development which meets the housing needs of the local community, having special regard to affordable housing for local people.					
Key Policies Strategic Policy G: Hous Development Policy 30:	Related Policies Development Policy 9: Conversion and Change of Use of Rural Buildings Development Policy 11: Affordable Housing in					
	Exception Si	•				
Indicator	Target	Outcome		Trigger Point		
Number of affordable	25 affordable housing	Adoption		Below 21 units granted		
housing units granted	units to be granted	AMR No 1:	2	planning permission		
planning permission	planning permission	AMR No 2: 14 per annum for				
per annum	per annum	AMR No 3: 1 consecutive years				
		AMR No 4:	2			
Analysis						

Out of the 15 new residential dwellings granted planning permission between April 2022 and March 2023, only 2 of these were affordable housing units. The numbers remain below the trigger point of 21 for the 4th consecutive year of monitoring.

The affordable units in 22/23 were two new residential units. The 2022/23 period saw no permissions granted to Housing Associations, and affordable housing provision by the private sector remains low. As with last year, external factors may have impacted upon the overall economy and housing market and influenced development with the National Park. The state of the national economy, following Brexit and Covid, and inflation and high interest rates may have dissuaded developers from

proceeding with plans to invest in housing. There has been an increase in the costs of house building materials; inflation coupled with stagnant wages and high cost of living makes it increasingly difficult to obtain mortgages.

The Authority depends on the delivery of the majority of affordable housing units by Housing Association on allocated sites. The National Park does not see housing development by large housebuilding companies. Small-scale developers building single plots are more prevalent; large schemes are mostly by Housing Associations, which provide 100% affordable provision.

The raising of the threshold in Service and Secondary settlements in the short form revision allows single units to be open market dwellings. This has resulted in permissions for a number of single, open market dwellings (9 in 2019/20, 3 in 2020/21, 5 in 2021/22). Had the policies of the previous ELDP had been applied, 5 of 7 permissions granted during 2021/22 would have been required to be affordable. Discounting units granted tohousing associations's, the low number of permissions for affordable homes may be partly a result of this change in threshold. The change may have encouraged small-scale developers to apply for single plots in areas where under the previous plan, would have had a requirement to be affordable (although there is no certainty that affordable housing would have come forwards)

The AMR figures over the last 4 years (and further) demonstrates that in the current economic climate, the private sector is not delivering affordable housing within the national park. Within the national park, no private allocations are coming forward for development, and therfore do not provide a contribution of affordable housing. There are no large housing developments coming forward, meaning the required % contribution of affordable housing from such sites is not being provided. This highlights the need to review the deliverability of the plan's housing figures and the viability of sites. There is more activity, albeit low numbers, from small, single plot developments, which tend to be self build / custom build plots by local developers, to provide for their own needs, and not developments purely for profit and investment purposes, to be made available on the market. This suggests that future policy may need to focus on the provision of housing for the local market, and affordable housing.

\boldsymbol{A}	ction	
, ,,	,,,,,,,,,,,,,,,,,,,,,,,,,,,,,,,,,,,,,,,	

Number of affordable housing units granted planning permission per annum is below 21 units for 3 consecutive years. A policy review is required as affordable housing is not being delivered and allocations are not coming forward.

The increasing pressures on the local housing market exacerbated by Brexit and Covid 19 and the resulting impact on the sustainability of local communities suggests that future LDP policies may need to focus on achieving accessible local market housing and affordable housing.

Provision of affordable homes for local communities is a key element of the plan's strategy. With persistent low numbers of units coming forwards, the development plan housing figures are not being delivered. The formal review was started in March 2023 and a review report has been drafted

Objective	Support appropriate development which meets the housing needs of the local community, having special regard to affordable housing for local people					
Key Policies		Related Policies				
Strategic Policy G: House				onversion and Change of		
Development Policy 30:	Affordable Housing	Use of Rural Buildings				
		Development Policy 11: Affordable Housing in				
	Exception Sit	ies				
Indicator	Target	Outcome		Trigger Point		
Number of affordable	25 affordable housing	Adoption		Below 21 units		
housing units	units to be completed	AMR No 1:	3	completed per annum		
completed per annum	per annum.	AMR No 2:	19	for 2 consecutive years		

	AMR No 3:	2	
	AMR No 4:	11	
Analycic			

Analysis

The number of affordable units completed during 2022/23 has increased to 11 from the previous 2 years, well below the target of 25 and below the trigger point of 21. The number of affordable housing units completed has been lower than the target for 4 consecutive years.

The low number of completions may have been due to the overall health of the property market and economy. External factors may have impacted upon the overall economy and housing market and influenced development with the National Park, such as uncertainty over Brexit and difficult borrowing environment for small builders and self-build projects. Factors such as Brexit and the Covid-19 pandemic has contributed to a significant increase in the cost of building materials. Inflation, high cost of living, coupled with stagnant wages may also be discouraging developers of custom build single plots/self build plots, with mortgages increasingly difficult to obtain.

The Authority is dependent on the delivery of affordable housing units by Housing Associations. In 2022-23, 9 affordable units were completed by Housing Associations, which given the low number of completions overall, has a significant impact on the figures for this monitoring year.

In the current economic climate, it does not appear that the private sector are delivering affordable housing within the National Park. Affordable housing delivery is heavly dependent on housing association activity, which generally appears to deliver a site every two years. It does not appear that the private sector can be relied upon to provide affordable housing.

Action

Number of affordable housing units completed per annum is below 21 units for 3 consecutive years (although the figure for 2020-21 (19 units) was just below the target..

Provision of affordable homes for local communities is a key element of the plan's strategy. With persistent low numbers of units completed, the development plan housing figures are not being delivered. Given the situation facing the communities of Snowdonia, it is considered that triggering a formal review is appropriate.

The increasing pressures on the local housing market exacerbated by Brexit and Covid 19 and the resulting impact on the sustainability of local communities suggests that future LDP policies may need to focus on achieving accessible local market housing and affordable housing The formal review was started in March 2023 and a review report has been drafted.

Objective	Support appropriate development which meets the housing needs of the local community, having special regard to affordable housing for local people					
Key Policies		Related Policies				
Strategic Policy G: House		•	•	nversion and Change of		
Development Policy 30: Affordable Housing		Use of Rural Developmen Exception Si	t Policy 11:	Affordable Housing in		
Indicator	Target	Outcome		Trigger Point		
Number of market units		Adoption		10 or more units per		
coming forward as a		AMR No 1: 0 annum granted				
result of non-viability		AMR No 2:	3	planning permission		

(i.e. units that are not		AMR No 3:	0	for three consecutive			
viable and have		AMR No 4:	3	years.			
therefore resulted in							
open market housing							
with a commuted sum).							
Analysis							
Commuting sums were received for three planning applications during 2022/23, resulting in 4 units.							
The three applications were for the conversion of buildings to residential use in the countryside, with							
one application providing 2 units.							
Action							

Objective	Support appropriate development which meets the housing needs of the local community, having special regard to affordable housing for local people						
Key PoliciesRelated PoliciesStrategic Policy G: HousingDevelopment Policy 9: Conversion and 0							
Development Policy 30:	Use of Rural Buildings Development Policy 11: Affordable Housing in Exception Sites						
Indicator	Target	Outcome		Trigger Point			
Number of affordable	6 units per annum	AMR No 1:	2	Below 5 units granted			
housing units granted		AMR No 2:	4	planning permission			
planning permission	AMR No 3: 0 per annum fo						
per annum via		AMR No 4: 0 consecutive years					
windfalls.		AMR No 4:	0				
Analysis							

No affordable housing units were granted planning permission via windfalls in 2022/23. The low figure should be seen in the context of the low number of permissions granted for all types of housing, 15, of which only 2 were affordable. External factors such as Brexit may have also had an impact on the economy and the overall housing market. As previously recognised, factors such as Brexit and the Covid-19 pandemic have contributed to a significant increase in the cost of building materials. Inflation, high cost of living, coupled with stagnant wages may also be discouraging developers of custom build single plots/self build plots, with mortgages increasingly difficult to obtain.

Previous low figures for affordable housing units permitted on windfall sites were taken into account during the revision of the LDP for 2016-2031 to ensure windfall sites are brought forward for development. The thresholds in the revised Plan was increased to assist sites coming forward; and the percentage provision of affordable housing units required for developments was reduced. It appears that a number of small open market windfall sites have come forwarded which fall below the threshold.

The raising of the threshold in Service and Secondary settlements allows single units to be open market dwellings, whereas previously they were required to be affordable. This has resulted in permissions for a number of single, open market dwellings within these settlement types over the first 3 years of monitoring. The low number of permissions for affordable homes may be a direct result of this change in threshold. The change may have encouraged small scale developers to apply for single open market plot in areas where under the previous plan, would have had a requirement to be affordable.

It does not appear that increasing the threshold in order to ensure greater deliverability and viability has resulted in an increase in windfall sites contributing towards affordable housing.

Action	The trigger point has been activated following two consecutive years of
	numbers falling below the target The contribution of windfalls in the plan
	may be too high and needs to be reviewed as part of the housing strategy.

Objective	Support appropriate development which meets the housing needs of the local community, having special regard to affordable housing for local people Communities					
Key Policies Strategic Policy G: Hous Development Policy 30:		Related Policies Development Policy 9: Conversion and Change of Use of Rural Buildings Development Policy 11: Affordable Housing in Exception Sites			· ·	
Indicator	Target	Outcome		Trigger Poi	nt	
Number of affordable	6 units per annum	Adoption		Below	5	units
housing units	·	AMR No 1:	2	completed	per a	annum
completed per annum		AMR No 2: 4 for 2 consecutive years			years	
via windfalls.		AMR No 3: 0				
		AMR No 4: 2				

2 affordable units completed on windfall sites during 2022/23.

The housing market in the National Park is localised in nature, relying on small local builders and self-build projects on small sites of less than five units. There are no regional house builders active in the market and therefore there is very limited speculative building of open market and affordable housing.

The target will need to be monitored closely over the next year to see if this is part of a longer term trend

Action	The trigger point has been activated following two consecutive years of
	numbers falling below the target. The contribution of windfalls in the plan
	may be too high and needs to be reviewed.

MF31

Objective	Support appropriate development which meets the housing needs of the local community, having special regard to affordable housing for local people						
Key Policies Strategic Policy G: Housing Development Policy 30: Affordable Housing Development Policy 9: Conversion and Change of Use of Rural Buildings		Related Policies					
Indicator	Target	Outcome		Trigger Point			
Number of affordable	3 units per annum	Adoption		Below 2 units granted			
housing units granted		AMR No 1:	0	planning permission			
planning permission		AMR No 2:	1	per annum for 2			
per annum via		AMR No 3:	1	consecutive years			
conversions.		AMR No 4:	2				
Analysis							

2 affordable housing units were granted planning permission via conversion during 2022/23, This follows 3 years when the number was below the trigger level of 2.

There may be general economic reasons for the low numbers. The need for a S.106 for an affordable dwelling may discourage developers, coupled with difficulties obtaining mortgages. Coupled with high

inflation, high building costs and stagnant wages, the current ecomomic climate does not encourage investment in conversions as affordable dwellings.		
was permitted		
Action	The trigger point has been activated, with three consecutive years of numbers falling below the target, but the number is higher than the target during 2022/23. Affordable housing is not being delivered via conversions; the plan policies are not being implemented and are failing to deliver; a review of the policy is required.	

Objective	Support appropriate development which meets the housing needs of the local community, having special regard to affordable housing for local people			
Key Policies Strategic Policy G: Hous Development Policy 30: Development Policy 9: C of Use of Rural Buildings	Affordable Housing Conversion and Change	Related Poli	icies	
Indicator	Target	Outcome		Trigger Point
Number of affordable	3 units per annum	Adoption		Below 2 units
housing units		AMR No 1:	3	completed per annum
completed per annum		AMR No 2:	4	for 3 consecutive years
via conversions.		AMR No 3:	2	
		AMR No 4:	0	
Analysis			•	
0 affordable units were o	completed via conversion	ns.		
Action	Development plan polic	Development plan policies are being implemented effectively		

MF33

Objective	Support appropriate development which meets the housing needs of the local community, having special regard to affordable housing for local people			
Key Policies Strategic Policy G: Hous Development Policy 30:		Related Police	cies	
Indicator	Target	Outcome		Trigger Point
Monitor uptake of affordable housing in smaller settlements	2 per settlement over the life of the Plan	Adoption AMR No 1: AMR No 2: AMR No 3: AMR No 4:	0 3 0 0	Take up of 2 units per settlement. Take up of more than two units per settlement relating to need. No take up after 4 years in any individual settlement.
Analysis				Settlement.

0 affordable dwellings have been permitted within smaller settlements.

Over the four year period of the AMR, affordable housing has only been provided within two of the 29 smaller settlements within the national park area. The affordable requirement with the need for a S.106, and difficultes obtaining a mortgage, may be discouraging development, coupled with other wider ecomomic factos, as outlined under other targets.

The target of 2 units per settlement appears ambitious (it would equate to 58 units), and does not appear to be deliverable and should be re-considered as part of the review. The increasing pressures on the local housing market exacerbated by Brexit and Covid 19 and the resulting impact on the sustainability of local communities suggests that future LDP policies may need to focus on achieving accessible local market housing.

Action	Development plan policies are not being implemented as intended and
	further research and/or investigation is required.

MF34

Objective	Support appropriate development which meets the housing needs of the local community, having special regard to affordable housing for local people			
Key Policies Strategic Policy G: Hous Development Policy 30: Development Policy 11: Exception Sites	Affordable Housing	Related Poli	cies	
Indicator	Target	Outcome		Trigger Point
Number of affordable	1 scheme completed	Adoption		Less than 1 scheme
housing units granted	every 4 years	AMR No 1:	0	completed every 4
planning permission		AMR No 2:	0	years.
and completed per		AMR No 3:	0	
annum on exception sites. The exception sites are not included in the housing requirement figure.		AMR No 4:	1	
Analysis				

No affordable housing units were permitted on an exception site during 2022/23. One affordable unit was completed on an exception site during 2022/23 (planning permission was granted in 2017). Suitable land owned by housing associations have already been allocated in the development plan, as opposed to being brought forward as exception sites.

The affordable requirement and the need for a S.106, plus difficulties obtaining a mortgage, may be discouraging development, coupled with other wider ecomomic factors, as outlined under other targets.

Action	Further Investigation/Research Required The figure for the first two years
	of monitoring falls below the trigger level and the Authority will investigate
	and continue to monitor future reports to distinguish trends.

Objective	Support appropriate development which meets the housing needs of the local community, having special regard to affordable housing for local people			
Key Policies Strategic Policy G: Housing Development Policy 30: Affordable Housing		Related Policies Development Policy 9: Conversion and Change of Use of Rural Buildings Development Policy 11: Affordable Housing in Exception Sites		
Indicator	Target	Outcome		Trigger Point
Monitor the size of		Adoption		
sites coming forward		AMR No 1:	See	
and the number of			analysis	
units proposed on each		AMR No 2:	See	
site.			analysis	
		AMR No 3:	See	
			analysis	
		AMR No 4:	See	
			analysis	
Analysis				
Of the 15 residential units granted planning permission, all were for single units, except for 1 permission to convert 2 units. The raising of the threshold to allow single open market dwellings in Service and Secondary.				

The raising of the threshold to allow single open market dwellings in Service and Secondary Settlements may have encouraged development to bring forward smaller sites

The housing market in the National Park is localised in nature, relying on small local builders and self-build projects on small sites of less than five units. There are no regional house builders active in the market and therefore there is very limited speculative building of open market and affordable housing. Large sites are mostly dependent on Housing Association activity.

Action Melyn	Development plan policies are not being	g implemented as intended and
	further research and/or investigation is re-	guired.

Objective	Support appropriate development which meets the housing needs of the local community, having special regard to affordable housing for local people			
Key Policies Strategic Policy G: Housing		Related Policies Development Policy 9: Conversion and Change of		
Development Policy 30: Affordable Housing		Use of Rural Buildings Development Policy 11: Affordable Housing in Exception Sites		
Indicator	Target	Outcome		Trigger Point
Monitor the affordable		Adoption		
housing targets and		AMR No 1:	Targets	
thresholds of sites			met	
coming forward.		AMR No 2:	Targets	
			met	
		AMR No 3:	Targets	
			met	

		AMR No 4:	Targets	
			met	
Analysis				
The units which had an affordable housing requirement have met the affordable housing target of the Eryri LDP. The review will need to consider the Affordable Housing targets and thresholds				
Action	Development plan pol further research and/or			nented as intended and

Objective	Support appropriate development which meets the housing needs of the local community, having special regard to affordable housing for local people			
Key Policies Strategic Policy G: Hous Development Policy Travellers Sites		Related Poli	cies	
Indicator	Target	Outcome		Trigger Point
If need is identified through the GTNA within the National Park consider suitable sites.	Continue to be part of the GTNA group	AMR No 1: AMR No 2: AMR No 3: AMR No 4:	See analysis See analysis See analysis See analysis See analysis	Failure to meet an identified need.

Local authorities have a duty to undertake gypsy and traveller accommodation assessments (GTAAs) under the Housing (Wales) Act 2014. Gwynedd and Conwy local housing authorities have completed their Gypsy and Traveller Accommodation Needs Assessments at local authority level early in 2016. The GTAA's for the Gwynedd and Conwy areas were submitted to the Welsh Government and it was found that there was no need within the National Park for a residential site or a transit/temporary stopping site for gypsy and travellers. Cyngor Gwynedd have established a new steering group for 2021 of which the Authority are members. In May 2021. Arc4 were commissioned to assist Gwynedd and Ynys Mon Councils to prepare a Gypsy and Travellers Accommodation Assessment to inform local housing strategies and Gypsy and Traveller site provision policies in Development Plans. The GTANA has been carried out in accordance with the methodology set out in the Welsh Government's Undertaking Gypsy and Traveller Accommodation Assessment. Again the GTANA did not identify the need for a site within the National Park.

The Authority will continue to be part of the project steering group to ensure that ongoing monitoring will be maintained and to identify whether further residential or temporary stopping places should be delivered to meet any further identified need. The Authority will use the Eryri LDP criteria based policy to judge proposals to meet future or unexpected demand.

Action	Development plan policies are being implemented effectively

Objective	Support appropriate development which meets the housing needs of the local community, having special regard to affordable housing for local people Communities			
Key Policies		Related Policies		
Strategic Policy G: Housing		Development Policy 9: Conversion and Change of		
Development Policy 30: Affordable Housing		Use of Rural Buildings		

		Development Policy 11: Affordable Housing in Exception Sites		
Indicator	Target	Outcome		Trigger Point
Monitor affordable		Adoption		
housing need figure		AMR No 1:	See	
identified through the			analysis	
LHMA and other		AMR No 2:		
appropriate local		AMR No 3:		
housing needs surveys		AMR No 4:		

Analysis

Local Housing Authorities are responsible for producing and updating LHMA in partnership with planning authorities and other stakeholders. Local Housing Authorities are responsible for producing and updating Local Housing Market Assessment (LHMA) in partnership with planning authorities and other stakeholders.

Conwy have released an interim LHMA intended to update the last Local Housing Market Assessment published in 2018. It is an interim document pending the next Assessment which will follow new guidance developed by the Welsh Government. The LHMA identifies a total of 1,145 additional affordable homes over the period 2022-2027 (229 units per year) for the whole of Conwy County. On a pro rata split of 4% for the part of Conwy area within the National Park boundary this equates to a total of 46 units over the 5-year period, an annual need of 9 units for the area of Conwy which falls within the National Park. There is little change in these figures from the previous LHMA for 2018-23.

Gwynedd Council have updated their LHMA for the period (2018-2023). Gwynedd LHMA (2018-2023) has identified an annual housing need figure of 707 for the Gwynedd area. Using a pro rata split of 19% for the part of Gwynedd area within the National Park boundary, gives an annual need of 134 and a total of 670 units over the 5 year LHMA period. The Authority will continue to work closely with Gwynedd and Conwy and use the findings of the LHMAs to help inform the type of dwellings required in terms of size and tenure mix.

Gwynedd and Conwy Housing Authorities are looking to commence LHMA's in the near future in accordance with new methodology released by the Welsh Government.

Gwynedd and Conwy have started the work of updating their LHMA which will be an important part of the evidence base for a review of the Eryri LDP in the future. The Welsh Government has introduced a new methodology for the production of a LHMA.

The Authority will continue to work closely with Gwynedd and Conwy and use the findings of the LHMAs to help inform the type of dwellings required in terms of size and mix of occupancy. During this monitoring year, the Rural Housing Enablers (RHEs) has undertaken a local housing needs survey in Llanuwchllyn.

Action Development plan policies are being implemented effectively

Objective	Support appropriate development which meets the housing needs of the local community, having special regard to affordable housing for local people			
Key Policies Strategic Policy G: Housing Development Policy 30: Affordable Housing		Use of Rural	t Policy 9: Co Buildings t Policy 11:	onversion and Change of Affordable Housing in
Indicator	Target	Outcome		Trigger Point
		Adoption		

Monitor the need for	AMR No 1:	See	
intermediate		analysis	
affordable housing	AMR No 2:		
needs through Tai Teg	AMR No 3:		
Register.	AMR No 4:		
Analysis			

The Local Authorities of North Wales and housing associations have established Tai Teg, a joint intermediate housing register which ise coordinated by Grwp Cynefin housing association. This register provides specific information about intermediate housing needs across the whole of north Wales and it ispossible to break down the information by settlement to provide an accurate figure of intermediate housing need within settlements across the National Park. This information is available to the Authority and housing associations.

The numbers of households on the Tai Teg register within the National Park in August 2023 was: Gwynedd: 134 for purchasing and 102 for rental;

Conwy: 87 for purchasing and 67 for retnal

There has been an increase in the numbers registered since 2022. As it is possible for households to be on both registers, and can choose up to three areas, there may be duplication. Figures are divided into community council areas, some of which contain areas outside the National Park.

Action	Development plan policies are being implemented effectively

MF40

Objective	Support appropriate development which meets the housing needs of the local community, having special regard to affordable housing for local people			
Key Policies Strategic Policy G: Housing Development Policy 30: Affordable Housing		Related Policies Development Policy 9: Conversion and Change of Use of Rural Buildings Development Policy 11: Affordable Housing in Exception Sites		
Indicator	Target	Outcome		Trigger Point
Revise existing SPG on Affordable Housing	By 2019	Adoption Existing Failure t		Failure to deliver
		AMR No 1:	SPG Revised and adopted	
		AMR No 2:		
		AMR No 3:		
		AMR No 4:		
Analysis				

A revised SPG for affordable housing was adopted in September 2019. This is a practical guidance note for applicants who intend to submit a planning application for an affordable dwelling to meet local needs which is available to download on the Authority's website. The Authority continues to discuss viability issues on a case by case basis making reference to the SPG on Affordable Housing

The SPG provides detailed information on how policies contained in the revised Eryri Local Development Plan (ELDP) (2016-2031) will be applied in practice by the Authority. The most relevant policies in the revised Eryri LDP are Strategic Policy G: Housing, Development Policy 30: Affordable Housing, Development Policy 11: Affordable Housing on Exception Sites and Development Policy 9: Conversion and Change of use of rural buildings.

The SPG was the subject of a 6 week public consultation between the 9th of July 2019 and the 18th of September 2019. The consultation report is available for viewing on the Authority's website.

The SPG has been updated to reflect current data on household income that guides the affordable price level of properties. The size of affordable housing units has also been defined so they commensurate with the needs of the intended household and remain affordable in perpetuity. The SPG has also been updated to reflect the most up to date data relating to commuted sum payments.

The Authority has produced a practical guidance note for applicants who intend to submit a planning application for an affordable dwelling to meet local needs which is available to download on the Authority's website. The Authority continues to discuss viability issues on a case by case basis making reference to the SPG on Affordable Housing.

Action Development plan policies are being implemented effectively
--

MF41

Objective	Support appropriate development which meets the housing needs of the local community, having special regard to affordable housing for local people				
Key Policies Strategic Policy G: Housing Development Policy 30: Affordable Housing Development Policy 17: Removal of Agricultural and Holiday Accommodation Occupation Condition		Related Policies			
Indicator	Target	Outcome		Trigger Point	
The number of	Substitution for a	Adoption		Less than 30% of all	
applications approved	condition restricting	AMR No 1:	0	approvals to remove	
for the removal of an	occupancy to	AMR No 2:	1	agricultural or holiday	
agricultural or holiday	affordable housing	AMR No 3:	0	accommodation	
accommodation		AMR No 4: 0 conditions			
occupancy condition					
Analysis					
During 2022/23, no applications were approved.					
Action Development plan policies are being implemented effectively					

Objective	and services throughout Encourage community	propriate provision and retention of key community facilities broughout the area. mmunity recreational facilities where they meet local needs offlict with the 'Special Qualities' of the Park.			
Key Policies Strategic Policy Ng:	Community Services	Related Policies Strategic Policy A: National Park Purposes a			
and Facilities Indicator	Target	Sustainable Development Outcome Trigger Point			
Number of new or improved community facilities in Local Service Centres, Secondary Settlements and Smaller Settlements	An increase in the number of new or	Adoption AMR No 1: AMR No 2: AMR No 3:	2 improved community facilities 2 improved community facilities 1 improved community facilities	Triggor Tourit	
		AMR No 4:			

Analysis	S
During 2	2022/23:
	Planning permission was permitted for demolishing the existing stone toilet block and installing adventure playground equipment for children at Capel Curig Community Centre were permitted
Action	Development plan policies are being implemented effectively

Objective	Support the appropriate provision and retention of key community facilities and services throughout the area.				
	Encourage community recreational facilities where they meet local needs and do not conflict with the 'Special Qualities' of the Park				
Key Policies		Related Police	cies		
Strategic Policy Ng: Co Facilities	Community Services and Strategic Policy A: National Sustainable Development				
Indicator	Target	Outcome		Trigger Point	
Number of community	No loss of viable	Adoption		Failure to deliver	
facilities lost through	facilities	AMR No 1:	No losses		
change of use		AMR No 2:	No losses		
		AMR No 3: No losses			
		AMR No 4:	No losses		
Analysis					
was permitted					
Action	Development plan policies are being implemented effectively				

MF44

Objective	Promote measures to encourage development that supports the vibrancy of the Welsh language and to protect communities from developments that are			
	insensitive to impact of	on the Welsh I	anguage.	·
Key Policies		Related Poli	cies	
Development Policy 18	8: The Welsh language			
and the Social and Cu	ıltural fabric of			
Communities				
Indicator	Target	Outcome		Trigger Point
Number of	No significant harm	Adoption		1 harmful scheme for
Community &	to the character and	AMR No 1:	No harmful	3 consecutive years
Linguistic Statements	language balance of		scheme or	or 3 harmful
submitted	a community		developments	developments in 1
		AMR No 2:	No harmful	year
			scheme or	
			developments	
		AMR No 3:	No harmful	
			scheme or	
			developments	
		AMR No 4:	No harmful	
			scheme or	
			developments	
Analysis				
During 2022/22 two community and linguistic statements were submitted. One was for an application				

During 2022/23, two community and linguistic statements were submitted. One was for an application to change land use to install 6 short term catering holiday units. Another statement was submitted with permission for a change of use and extension of a dwelling into the owner's flat and 13 staff accommodation units, and a community centre for staff together with associated parking.

Action Development plan policies are being implemented effectively

	Promote measures to encourage development that supports the vibrancy of the Welsh language and to protect communities from developments that are insensitive to impact on the Welsh language.			
Key Policies Development Policy 18: The Welsh language and the Social and Cultural fabric of Communities		Related Police	cies	
Indicator	Target	Outcome		Trigger Point
effectiveness of the Community and	Number produced in compliance with policy. Assess effectiveness.	AMR No 1: AMR No 2: AMR No 3: AMR No 4:	See analysis	

The Community & Linguistic Statements that have been submitted in previous years enabled the Authority to make an informed decision on applications that may have had an effect on the Welsh language within communities. They have also provided an opportunity for applicants to demonstrate positive influences on communities, particularly where the development serves to meet local needs. In response to any negative impacts of the development, the statement also gives the applicant the opportunity to expand on the benefits of the development and to present evidence of mitigating factors relevant to the application and planning.

Action Development plan policies are being implemented effectively .	
--	--

MF46

Objective	Promote measures to encourage development that supports the vibrancy				
	of the Welsh language and to protect communities from developments that				
	are insensitive to impa	are insensitive to impact on the Welsh language			
Key Policies		Related Police	cies		
Development Policy 18	: The Welsh language				
and the Social and Cultural fabric of					
Communities					
Development Policy 10	Development Policy 10: Advertisements and				
Signs					
Indicator	Target	Outcome		Trigger Point	
Encouraging Welsh or	An increase in Welsh	Adoption			
bi-lingual signage	or bi-lingual signage	AMR No 1:	Increase		
		AMR No 2:	Increase		
		AMR No 3:	Increase		
		AMR No 4:	Increase		
Analysis					
During 2022/22, applicants have been encouraged to produce bilingual signs. During this Appual					

During 2022/23, applicants have been encouraged to produce bilingual signs. During this Annual Monitoring period, 6 out of 7 applications for advertisement consent were bilingual. Five signs were interpretation boards, and one for a pub. Permission for signs to a shop in Betws y Coed was not bilingual.

The Authority is in the process of drafting an SPG on Advertisement and is reviewing the existing SPG on Welsh Language; both will contain guidance on Encouraging Welsh or bi-lingual signage

Action	Training Required: The policies of the development plan are not being
	implemented as intended and officer training is required.

Objective	Promote measures to encourage development that supports the vibrancy of the Welsh language and to protect communities from developments that are insensitive to impact on the Welsh language			
Key Policies Development Policy 18: The Welsh language and the Social and Cultural fabric of Communities		Related Policies		
Indicator	Target	Outcome		Trigger Point
Encouraging the use of	An increase in Welsh	Adoption		
Welsh place names for	place names for new	AMR No 1:	See	
new developments	developments		analysis	
		AMR No 2:	See	
			analysis	
		AMR No 3:	See	
			analysis	
		AMR No 4:	See	
A 1 :			analysis	

Analysis

There are a number of initiatives being undertaken by the Authority that encourage the use of the Welsh language and seek to protect Welsh place names. They are also actions under the objectives of the Authority's Management Plan (Cynllun Eryri). Such projects positively promote the language, which gives the National Park its sense of place. Through participating in such schemes, individuals will have increased awareness of the language and may be more minded to retain Welsh names for new developments and adopt bilingual policies for businsess.

- Ysgwrn, the Carneddau Landscape Partnership Scheme and the Harlech and Ardudwy Cultural Heritage Scheme offer a wide variety of opportunities for people to socialise, engage with heritage and participate through the medium of Welsh. These opportunities include volunteering, skills development, activities and events. Yr Ysgwrn adds to Curriculum for Wales resources. The Authority has officially approved the use of the names Yr Wyddfa and Eryri in all languages. There was a positive response to the decision and a number of national bodies are following the same path, leading to better awareness of Welsh place names and an understanding of their significance. Place name projects are being planned with Pontio (Bangor) and for the National Eisteddfod 2023. All medium/large planning applications must carry out a linguistic assessment and demonstrate that there is no adverse effect before being granted.
- All volunteers are encouraged to take part in the Ambassador scheme as an introduction to the NP.
- The Cader Idris Voluntary Warden scheme was established similar to Yr Wyddfa, to encourage learners to practice when they are out on patrol. 65% of Yr Wyddfa volunteers are fluent in Welsh, 20% of Cader Idris volunteers are fluent in Welsh.
- The Carneddau Landscape Partnership Scheme and the Harlech and Ardudwy Cultural Heritage Scheme are collecting place names to contribute to the List of Historical Welsh Names. The names are interpreted and promoted through creative projects.
- In 2022, the National Park Authority decided to officially adopt the names Eryri and Yr Wyddfa in all languages. This decision has prompted similar action by other national bodies and has inspired better awareness of Eryri's place names and their cultural significance.
- Principles for dealing with place names were adopted by ENPA, in order to harmonize the
 use of place names. The list of lake names is about to be harmonized by the Place Names
 Standardization Panel and this will lead to consistency in the names of Snowdonia's peaks
 in due course.
- Eryri Ambassadors: An ambassador programme to improve the learning experience of Eryri's Special Qualities. There are over 900 ambassadors who carry out modules, one of which is

	uage and there are elements of legends, place names and the use of the ny of the other modules.
Action	The policies of the development plan are implemented effectively. Continue to monitor and encourage the use of Welsh names for new developments.

Objective	Support appropriate development which meets the housing needs of the local community, having special regard to affordable housing for local people Support the appropriate provision and retention of key community facilities and services throughout the area. Encourage community recreational facilities where they meet local needs and do not conflict with the 'Special Qualities' of the Park Promote measures to encourage development that supports the vibrancy of the Welsh language and to protect communities from developments that are insensitive to impact on the Welsh language			
Key Policies Strategic Policy G: Housing Strategic Policy A: National Park Purposes and Sustainable Development Development Policy 18: The Welsh language and the Social and Cultural fabric of Communities Strategic Policy B: Major Development		Related Policies Development Policy 30: Affordable Housing		
Indicator	Target	Outcome		Trigger Point
Number of planning	All large development	Adoption		Failure to secure
obligations secured on	2.32 2.2.2.2.	AMR No 1:	0	obligations where
larger development		AMR No 2:	0	necessary on 2 or
		AMR No 3:	0	more sites in 3 years
		AMR No 4:	0	
Analysis				
During 2022/23 no large scale development requiring a planning obligation were submitted.				
Action	Development plan polic	cies are being	implemented	l effectively

Further research and consideration to inform amendments to the Eryri LDP

- 5.41 The number of housing completions for 2022/23 was 22 units, an increase from last years' completion figure of 13 units. The completion figure is well below the average annual housing requirement target of 51 units. The Housing Trajectory shows an annual shortfall against the Annual Anticipated Housing Requirement (AAR) during 2022/23 with this years' completions of 22 units below what was anticipated (51 AAR vs 22 actual completions, 57% in percentage terms). The number of dwellings that have been completed annually have been consistently below the (AAR) of 51 dwellings per annum since 2016-17. There is a shortfall of -42% for cumulative required build rate from the start of the plan period, 2016-17, up to 31st March 2023. The plan is falling significantly short of what is intended; there has been a shortfall of cumulative housing completions against the AAR for 5 consecutive years.
- There may be several local and wider national reasons for the low numbers. The housing market in the National Park is localised in nature, relying on small local builders and self-build projects on small sites. There are no regional house builders active in the market and therefore there is very limited speculative building of open market and affordable housing. The decrease may in part be due to the difficult borrowing environment for developers, small builders, and self-build projects. There has been a general trend in lower numbers of completions between 2015 and 2019 within the National Park and at an all-Wales level. Changes in the Authority's housing policies through the recent Eryri LDP revision by increasing the thresholds before requiring affordable housing provision within settlements, were expected to stimulate the housing market to increase choice and overall completion rate as well as supporting small builders and the local economy, however this has not happened in the first three years of monitoring the policy.
- 5.43 The delivery of affordable housing in the National Park depends considerably on Housing Association activity. Permissions and completions by Housing Associations helped to increase the affordable housing figures for the second year of monitoring, but were absent from the first and third year. The Authority must continue to work closely with Housing Associations to ensure that affordable sites continue to come forward and are delivered. The AMR housing numbers over the first 3 years of monitoring (and further) demonstrates that in the current economic climate, the low number of private sector housing devlopment is not delivering affordable housing within the National Park and that affordable housing delivery is heavily dependent on Housing Associations. No private allocations are coming forward for development, and therefore do not provide a contribution of affordable housing. There are no large private sector allocations, windfall sites or exceptions sites coming forward, meaning the required % contribution of affordable housing from such sites is not being provided. It may demonstrate that large scale private developments are not deliverable within the national park area, or that there is no private sector interest to develop within the National Park. There is more activity, albeit low in numbers, from single plot developments, which tend to be self build plots/ custom build plots by local developers, to provide for their own needs, and not development purely for profit and investment purpsoses. This suggests that future policies may need to focus on the provision of housing for the local market, and affordable housing. The replacement Plan will need to consider what can realistically be delivered by the industry (private, social and self / custom build) in Eryri.
- 5.44 The number of second homes and short-term holiday lets has become a significant issue within the national park and the wider North West Wales area. Increasing numbers are contributing to increased house prices and a reduced housing stock available to rent or purchase by the local community. This has an effect on the sustainability of viable communities and the Welsh language. Regulatory changes are to be introduced which will allow greater control of changes between different types of residential uses and the

formation of planning policies. This will require gathering of further evidence for careful consideration and collaboration with other authorities, together with public consultation. Work to introduce an Article 4 direction would involve a considerable amount of resources and may have a significant impact on the local housing market.

- 5.45 The 2018 based household projections for the National Park were published in May 2021. These projections estimate that between 2018 and 2028 the population of the Park will decrease by 1.92%. During the same period the households in Snowdonia is projected to increase by 40 units (0.3%), a very modest increase within a 10-year period. A falling population and slower new household formation rates suggests that a lower overall housing requirement figure may be more suitable when amending the LDP. A lower housing requirement figure would also reflect past completions and the current housing development industry's ability to deliver within the National Park.
- 5.46 Due to increasing pressures on the local housing market exacerbated by Covid 19 and the resulting impact on the sustainability of local communities; a review of LDP housing policies is required. Initial analysis of house prices, incomes, second homes and holiday let data for the National Park area suggests that LDP policies should focus on achieving accessible local market housing and affordable housing to secure the long-term viability of Snowdonia's local communities.
- 5.47 Further research is required to explore local market housing and primary residency housing policies, analyse relevant evidence and indicators and examine how they have been implemented and delivered in other Authorities. Further work is needed to investigate the possibility of considering local market housing as well as re-examining the housing development boundaries and assess settlement capacities.
- 5.48 The Welsh Government has set an ambition to see the number of people able to enjoy speaking and using Welsh reach 1 million by 2050. To deliver on this aim, the LDP must support, promote and enhance the Welsh language as a viable community language by ensuring that there are sufficient and proportionate employment and housing opportunities to sustain local communities. Specific policies will need to provide further guidance to ensure that development of an appropriate scale, type and character is delivered to meet the needs of local communities. Furthermore, the amended LDP will need to ensure that development occurs at a rate which can be absorbed and assimilated without damaging the character of communities. Adverts and signs are a method of promoting the distinctive culture of Snowdonia and can contribute enormously to the Sense of Place. When amending the LDP it will be important that policies ensure that adverts and signs are provided bilingually and expect new developments and streets to have Welsh names.
- 5.49 Further detailed research and analysis will be undertaken of the type of sites that have been permitted in the National Park since the adoption of the LDP. Housing data will need to be analysed in respect of the number of private sector, self-build, intermediate and social housing units brought forward in the National Park and compare with other rural areas and national patterns. The Authority will also need to analyse windfall development and potential sites. The data will feed into the evidence base included in the Housing Background Paper, to inform the next review.
- 5.50 The potential contribution of a community-led housing, co-operative housing and land trusts should also be considered. The Authority is exploring the possibility of creating and funding a community led housing officer post, along with other partners, to work with communities and explore potential Community led housing schemes. Discussions will continue with partners and local communities.

5.51 Collaboration with Gwynedd and Conwy local housing authorities with continue to assist with the implementation of their Housing Strategies. The Authority will seek to assist with Cyngor Gwynedd's recent Housing Action Plan, its housing need identification work, and any plans to develop affordable housing within the National Park area.

Case Studies

Land at Cysgod y Coleg, Bala.



During 2020/21, planning permission was granted for a housing development in Bala. The 9 approved units make a significant contribution to the sites with permission numbers for 2020/21. The land, which is adjacent to a housing estate previously developed by a housing association, was allocated for 10 affordable units for local needs under Strategic Policy G (Housing) of the ELDP 2016-31.

The site developer and owner is Adra, the Housing Association. The permission granted was for the construction of 9 affordable dwellings (3 two bedroomed bungalows and 6 two bed houses) and associated parking and garden areas. The proposal includes the provision of a $91m^2$ of amenity space on the site which will be available to all the local children. Due to the inclusion of the play area, it was concluded that the provision of 9 dwellings on the site as opposed to the allocated figure of 10 was acceptable. Evidence was provided by the applicant, which identified a need for two bedroomed houses in the Bala ward. Construction has already commenced on the site.

All 9 houses have been completed and are now occupied. All dwellings have air sourced heat pumps and solar panels.

6 SUPPORTING A SUSTAINABLE RURAL ECONOMY

This section delivers a response to the following objectives:

Encourage sustainable economic growth by supporting a rural economy that provides employment opportunities and maintains thriving communities.

Support tourism and outdoor recreation which maximise local economic benefits, minimise environmental impact and are in sympathy with the 'Special Qualities' of the National Park

Employment

- 6.1 There have been five applications permitted during 2021/22 that resulted in an estimated increase of 834.42m² new floor space for employment purposes. These applications were for;
 - Change of use of annexe to accommodate sports massage business near Tywyn
 - Siting of office building within car park in Llanelltyd (to accommodate care staff)
 - Siting of single-story temporary site offices and toilet block for 18 months as a base for the initial construction stages of National Grid's Snowdonia Visual Impact Provision (VIP) at the Trawsfynydd Enterprise Zone.
 - Change of use of part of agricultural building to re-locate guns and ammunition sales business near Llandecwyn
 - Retrospective application for alterations and change of use of outbuilding to food and drinks outlet and erection of 4 wooden covered pods for outdoor catering in Betws y Coed
- 6.2 Work has begun on a collaborative study (between Snowdonia National Park, Gwynedd Council and Anglesey Council) which will look at reviewing and assessing the employment land provision to assist in forming the evidence base for the Eryri Local Development Plan revision.
- 6.3 In July 2020, Welsh Government published 'Building Back Better Places The Planning System Delivering Resilient and Brighter Futures Placemaking and the Covid 19 recovery'. The documents seeks to highlight the key existing planning policies and tools which should be used by all sectors in the environmental, social, cultural and economic recovery of Wales, recognising the continuing need for Planners to operate within a wider context of priorities and action at all scales.
- 6.4 The document also notes that economic forecasts and surveys, will need to be reexamined to ensure that the supply of land for employment uses is adequate and fit for the future, taking into account the need for a choice of sites. This will form part of the assessment undertaken between the National Park, Gwynedd Council and Anglesey Council mentioned previously. Regarding strategic employment sites, 'Building Back Better Places' notes that local planning authorities should continue to assess if these are still needed or how needs may change, and work collaboratively across a region to designate land if there is a realistic prospect of it being developed in the medium term. With the rise of home-working, the review will also need to consider retail and town centres as flexible workplaces for remote workers to congregate together for the sharing ideas office environments facilities. of and access to and
- 6.5 'Building back better places' also notes that whilst there is undoubtedly a need for economic recovery, which the planning system should facilitate, this should not be at the expense of quality, both in terms of health and well-being and in response to the

- climate and nature emergencies. This is also consistent with the Sandford Principle, which is key to the workings of the National Parks.
- 6.6 In 2019, representatives from the North Wales Economic Ambition Board, Welsh Government and UK Government came together to agree and sign the North Wales Growth Deal. The deal is estimated to be worth more than £1bn to north Wales, and will aim to have a positive impact on thousands of households, businesses and organisations across the area. The programmes within the deal include projects on;
 - Low carbon energy
 - Advanced manufacturing
 - Land based industries (agriculture and tourism)
 - Land and property
 - Skills and employment
 - Digital connectivity
 - Strategic transport
- 6.7 The objectives of the deal, according to Ambition North Wales, will be to create around 4,200 new jobs and provide £2.4bn additional GVA. In terms of the National Park, a project linked to the deal is the ambition to bring an SMR development to Trawsfynydd, and Ambition North Wales are working with the lead sponsor, Cwmni Egino, to develop the site.

Snowdonia Enterprise Zone

- 6.8 The Snowdonia Enterprise Zone that includes the former nuclear power station site at Trawsfynydd and the former airfield at Llanbedr has the potential to create new quality job opportunities. The site at Llanbedr had previously been shortlisted as a possible location for a Spaceport during 2015; however, Industrial Strategy funding was awarded in 2018 to a proposed vertical launch spaceport in Sutherland, Scotland, bringing an end to the potential of a vertical launch facility at Llanbedr. However, potential horizontal launch sites such as those potentially planned in Cornwall, Glasgow Prestwick and Llanbedr are to be boosted by gaining access to a new £2million development fund.
- 6.9 Within the Enterprise Zone Designation at Llanbedr, uses associated with aviation, aerospace will be encouraged by the National Park, alongside other B1, B2 and B8 uses. At Trawsfynydd Enterprise Zone, policies direct uses towards those connected to nuclear decommissioning, low carbon energy business, energy generation technologies and research and development. No applications for development within the Snowdonia Enterprise Zone have been received during the period of the AMR, however it was announced during June 2020 that the Trawsfynydd site had been selected to lead on Magnox's reactor decommissioning project in the UK. This will see decommissioning work brought forward and secure employment in the area. It is envisaged that there will be a decommissioning programme of 20 years at the site, with three main phases. In order to ensure that the National Park are kept up to date with the latest developments within the Trawsfynydd site, Policy officers are part of the Trawsfynydd Strategic Site Group meetings as well as the UK wide Nuleaf (nuclear legacy advisory forum) groups. An additional Nuleaf group has recently been set up with a Welsh focus and the first meeting will be held during late 2021.
- 6.10 As previously discussed in Chapter 3, the 'Future Wales 2040' document does highlight the real possibility of a SMR being located at Trawsfynydd in the future. Whilst it may not be within the next LDP timescale, it will be important for the Authority to be involved

- in future discussions about the possibility of the SMR being located in Trawsfynydd and its implications for the National Park.
- 6.11 Currently there are ambitions to bring forward a programme which would involve construction for an SMR, at the Trawsfynydd site, to begin in 2027. Current ELDP policies recognise that this site could accept low carbon energy businesses and energy generation technologies, provided there are no negative effects on the landscape. The objectives for the site (and the SMR development), according to Ambition North Wales, are to:
 - Save up to 2,660,000 tonnes of CO2e savings
 - Create up to 557 new jobs
 - Generate up to 700MW new installed capacity using low carbon energy

Tourism and Recreation

- 6.12 The main changes to the Visitor Accommodation policies within the ELDP 2016-2031 adopted in February 2019, were the two new policies, Development Policy 28: New Build Serviced Accommodation, and Development Policy 29: Alternative Holiday Accommodation. The new Visitor Accommodation SPG was adopted on January 22nd 2020.
- 6.13 Policies within the Local Development Plan support tourism and outdoor recreation that maximise local economic benefits. A number of applications have been approved since the adoption of the LDP 2016-2031, that have resulted in improvements to tourism facilities.
- 6.14 Following the relaxation of restrictions after the first lockdown, the National Park saw an increase in visitor numbers above previous years, as more decide to take their holidays within the UK. This resulted in significant pressures on visitor management and the environment. This led to an increase in the occurrence of wild camping and camper vans/motor homes staying overnight in areas such as laybys, car parks and private land for overnight stays, rather than formal sites. Motor home numbers and resulting pressures remained high during the 2021/22 period. Tourism is integral to the National Park economy and caravan and camping sites will have lost income during 2020 and will not have benefited from motor homes not using formal sites. In the short-term various actions have been taken by the Authority, in collaboration with the Local Authorities and other Bodies, on prevention, education and information. Snowdonia's current Local Development Plan policies do not permit any new camping or touring caravan sites (which includes campervans/motor homes) due to their effect on the landscape and Special Qualities of the National Park There are calls from the tourism sector for the provision of small 'aires' sites for motor homes with basic facilities, for instance on car parks within settlements. Cyngor Gwynedd have announced they will be trailing 'Aires' sites over a period of 3 years, aiming to commence during 2023. These will be located on existing council owned car parks (Criccieth, Llanberis, Caernarfon, Pwllheli). No site has been determined within the boundaries of the National Park.
- 6.15 It remains to be seen if the increase in tourist visitor number and motorhomes is a long-term trend. If conditions make it once more convenient to travel outside the UK, visitor number could reduce from levels seen this year

Retail

- 6.16 A retail survey was undertaken during October 2022 in Aberdyfi, Bala, Betws y Coed, Dolgellau and Harlech. The average percentage of the vacant units for the five towns was 9.9%, which is slightly higher than the 9.2%seen in the 2021 study.. At a national level, the number of vacant retail units has continued to increase since 2022. The figure for the second quarter of 2023 was 17%, an increase of 0.3% compared to the same period in 2022 (reported by the Retail Consortium Wales). An additional retail survey will be carried out during the winter summer months of 2023 and will be reported in next year's annual monitoring report to see if the trend has continued. Two applications were permitted for extensions and changes to retail units during 2022/23.
- 6.17 Welsh Government's 'Building Back Better Places (June 2020)' notes its intention to revitalise town centres within Wales. Throughout Wales, the Covid lockdowns meant that retail and commercial centres became deserted and supermarkets and convenience shops became the only few shops open. The economic consequences meant that many retailers were struggling financially which could lead to higher vacancy rates in commercial centres. Welsh Government note that the planning system must respond to this situation by ensuring that the retail and commercial centres can operate as flexibly as possibly. This will begin by setting out a clear vision for each centre within LDPs, as well as establishing realistic and sensible boundaries for centres, with the identification of sites for redevelopment. This means that the role and function of established shopping areas must be reassessed and sometimes difficult decisions about the future of some of these centres will need to be made, master planning will be a particularly useful tool in this respect.
- 6.18 Welsh Government note that centres should become places where a variety of retail, employment, commercial, community, leisure, health and public sector uses come together in a hub of activity to make them viable as go-to destinations once more. Evidence suggests that traditional retailing uses will not be as prevalent and the demand for new retail space will be very low for the foreseeable future, therefore primary retail areas will need to be urgently reviewed. This must be realistic and not done in the expectation that retail occupiers will return in the numbers prior to the pandemic. Unreasonable and inflexible policies should be challenged through the development plan process, as much more creative thinking will be needed to reimagine and repurpose these areas.
- 6.19 Retail assessments in Local Development Plans should be replaced by Town Centre Assessments. They should no longer look at retail need alone but encapsulate a wider array of use requirements, particularly in the employment, leisure and public service sectors.

Objective	bjective Supporting a Sustainable Rural Economy			
Key Policies Strategic Policy H: A Sustainable Rural Economy (H) Related Policies Development Policy 19: New employme training development Development Policy 24: Retail (24)			, ,	
Indicator	Target	Outcome	Trigger Point	
New employment floor space built in the Local Service Centres	Increase in new employment floor space	AMR No 1: 0 AMR No 2: 0 AMR No 3: 0 AMR No 4: 0	Failure to deliver	
Analysis No new employment floor space was built in Local Service Centres during 2022/23. See MF51 for				
new employment floor spaces in other areas of the National Park. Permission was given for the siting of a storage container as an additional storage facility in Dolgellau but resulted in no employment floor space increase.				
Action	areas during the revi	ovision will be assessed and review of the plan and this work has nedd Council and Anglesey Coun	s already started in	

MF51

Objective	Supporting a Sustaina	able Rural Economy	
Key Policies		Related Policies	
Strategic Policy H: A	Sustainable Rural	Development Policy 19: New	employment and
Economy (H)		training development	
Development Policy 9: Convers use of rural buildings Development Policy 24: Retail (2)			J
Indicator	Target	Outcome	Trigger Point
Total new employment	Increase in new	AMR No 1: 2367.77 m ²	Failure to deliver
floor space built in	employment floor	AMR No 2: 463.18m ²	
National Park	space	AMR No 3: 834.42m ²	
(including conversions)		AMR No 4: 3356m ²	
Analysis			

Nine applications were permitted for areas of new employment within the National Park during this monitoring period, some of which resulted in new employment floorspace.

- Change of use and extension of a dwelling into the owner's flat and 13 staff accommodation
 units, and a community centre for staff together with associated parking, The Acorns, Betws
 y Coed. Demolish the existing wartime hut and build a new storage building, Old Sea Scouts
 Hut, Llanbedr.
- Create a 12m x 12m hard floor with power and water supply, Boatyard, Aberdyfi
- Construction of a side extension and a new building in the bin area, Morfa Stores Harlech.
- Change of use of part of the existing laundry to provide take-out facilities for site
 users only, Barcdy Camping and Caravan Site, Talsarnau.Demolition of side extension,
 erection of two double storey extensions on either side of the property, installation of external
 stairs and new signs, Abbasi's Restaurant, Betws y Coed
- Installation of a catering cabin for a temporary period (until 31st December 2023), Caffi Colwyn, Beddgelert
- Extension to the back and side of the existing cafe, Caffi Madlen, Betws y Coed

• Change of use from domestic outbuildings to a cafe (Use class A3) and associated soft play area for children, Royal Oak Betws y Coed.

The total of 3356m2 of new employment floor space is based on information submitted with the planning application which may include an area outside the development area. Because of this it is assumed that the total is less than 3356m2 but that there has been an increase in employment floor space during the latest AMR period.

Action Development plan policies are being implemented effectively.

MF52

Objective	Supporting a Sustaina	able Rural Economy		
Key Policies Strategic Policy H: A Economy (H)	Sustainable Rural	Related Policies		
Indicator	Target	Outcome Ti	rigger Point	
Number of additional	Increase in number	AMR No 1: Increase Fa	ailure to deliver	
jobs created	of additional jobs	AMR No 2: Increase		
	created	AMR No 3: Increase		
		AMR No 4: Increase		
Δnalveis	_	·		

There were applications permitted which resulted in increases in employment floor space within the National Park (as highlighted in MF51, although they could not be considered as significant contributors to job increases.

Examples include:

- Change of use and extension of a dwelling to the flat for the owner and 13 staff accommodation units for the Waterloo Hotel and the Royal Oak, and a community centre for staff together with associated parking, The Acorns, Betws y Coed
- Demolition of the existing wartime hut and erecting a new storage building, Old Sea Scouts Hut. Llanbedr
- Create a 12m x 12m hard floor with power and water supply, Boat Yard, Aberdyfi
- Construction of a side extension and a new building to the bin area, Morfa Stores Harlech
- Change of use of part of the existing laundry to provide catering facilities for the users of the site only, Barcdy Camping and Caravan Site, Talsarnau
- Demolish a side extension, erect two double storey extensions on either side of the property, install external stairs and new signs, Abbasi's Restaurant, Betws y Coed
- Installation of a catering cabin for a temporary period (until 31st December 2023), Caffi Colwyn, Beddgelert
- Extension to the back and side of the existing cafe, Caffi Madlen, Betws y Coed
- Change of use from domestic outbuildings to a cafe (Use class A3) and associated soft play area for children, Royal Oak Betws y Coed.
- .

The exact number of additional jobs created is not known, but they will lead to an increase in the number of additional jobs in the National Park..

Action Development plan policies are being implemented effectively.

Objective	Objective Supporting a Sustainable Rural Economy			
Key Policies Strategic Policy H: A Sustainable Rural Economy (H) Related Policies Development Policy 19: New employr training development Development Policy 9: Conversion and of use of rural buildings Development Policy 24: Retail (24)			ion and change of	
Indicator	Target	Outcome		Trigger Point
Amount of employment land (ha) and floor space (sq m) redeveloped to other uses	No loss of employment land/floor space unless in line with the Policy	AMR No 1: AMR No 2: AMR No 3: AMR No 4:	0 0 0	Supply of employment land/premises lost not in line with Policy. 1 scheme lost for 3 consecutive years or 3 schemes lost in 1 year.
Analysis No employment land or floor space was lost to other uses during this monitoring period.				
Action	Action Development plan policies are being implemented effectively.			

MF54

Objective	Supporting a Sustaina	able Rural Economy		
Key Policies		Related Policies		
Strategic Policy H: A	Sustainable Rural	Development Policy 19: New	employment and	
Economy (H)		training development		
Development Policy 9: Conversion and changuse of rural buildings Development Policy 24: Retail (24)			ŭ	
Indicator	Target	Outcome	Trigger Point	
Employment land and		AMR No 1: n/a		
premises vacancy rate		AMR No 2: n/a		
		AMR No 3: n/a		
		AMR No 4: n/a		
Analysis				

An update to the Employment background paper was completed during 2017 that concluded that no more employment land would need to be allocated within the National Park. This was because there were many vacant units in employment sites within the Park and numerous vacant and available sites outside the Park that could be used for employment purposes. Work has begun on a collaborative study (between Snowdonia National Park, Gwynedd Council and Anglesey Council) which will look at reviewing and assessing the employment land provision. to assist in forming the evidence base for the Eryri Local Development Plan review.

Action	Development plan	policies are being i	mplemented effectively.

Objective	Supporting a Sustaina	Supporting a Sustainable Rural Economy			
Key Policies Strategic Policy H: A Economy (H)	Sustainable Rural	Related Polic Development training devel	Policy 19: New	employment and	
Indicator	Target	Outcome		Trigger Point	
Monitor employment		AMR No 1:	n/a		
land and industrial		AMR No 2:	n/a		
buildings available in		AMR No 3:	n/a		
close proximity to the		AMR No 4:	n/a		
National Park					
boundary					
Δnalveie					

The Employment Background Paper update undertaken in 2017 came to the conclusion that there were numerous employment and industrial sites around the National Park boundary and that many of these had high levels of vacancies. Therefore as noted it was concluded that no new employment land allocations would need to be allocated within the National Park.

Work has begun on a collaborative study (between Snowdonia National Park, Gwynedd Council and Anglesey Council) to look at reviewing and assessing the employment land. The project is in the early stages of formulating a brief, but the end result will assist in forming an evidence base for a review of Eryri's Local Development Plan.

Action Development plan policies are being implemented effectively.

MF56

Objective	Support	ing a Sustain	able Rural Eco	nomy	
Key Policies			Related Poli	cies	
Development Policy	27:	Snowdonia			
Enterprise Zone (27)					
Indicator	Target		Outcome		Trigger Point
Monitor de-			AMR No 1:	n/a	
commissioning of			AMR No 2:	n/a	
Trawsfynydd Nuclear			AMR No 3:	n/a	
Power Station and			AMR No 4:	n/a	
possible alternative					
uses for consideration					
in review					
Analysis					

It was announced during June 2020 that the Trawsfynydd site had been selected to lead on Magnox's reactor decommissioning project in the UK. This will see decommissioning work brought forward and secure employment in the area. It is envisaged that there will be a programme of 20 years at the site, with three main phases.

In order to ensure that the National Park are kept up to date with the latest developments within the Trawsfynydd site, Policy officers are part of the Trawsfynydd Strategic Site Group meetings as well as the UK wide Nuleaf (nuclear legacy advisory forum) groups. An additional Nuleaf group has recently been set up with a Welsh focus and the first meeting will be held during late 2021.

Currently there are ambitions to bring forward a programme which would involve construction for an SMR, at the Trawsfynydd site, to begin in 2027. Current ELDP policies recognise that this site could accept low carbon energy businesses and energy generation technologies, provided there are no negative effects on the landscape.

Officers from the Policy Department are working with Magnox to form a Planning Framework for the site and for the decommissioning process. A draft of this document will be submitted by Magnox by the end of 2023 and an update will be given in the next AMR.

Action Development plan policies are being implemented effectively.

MF56a

Objective	Suppor	ting a Sustaina	able Rural Ecc	nomy	
Key Policies			Related Poli	cies	
Development Policy	27:	Snowdonia			
Enterprise Zone (27)					
Indicator	Target		Outcome		Trigger Point
Types of development			AMR No 1:	0	
coming forward within			AMR No 2:	0	
Snowdonia Enterprise			AMR No 3:	1	
Zone			AMR No 4:	1	
Analysis					
One application was received for development within the Eryri Enterprise Area during the period of					
the AMR. This was for a certificate of legality (proposed use) to lower the height of the two reactor					
buildings.		0 , .			

Action Development plan policies are being implemented effectively.

MF56b

Objective	Support	ing a Sustaina	able Rural Eco	nomy	
Key Policies			Related Poli	cies	
Development Policy	27:	Snowdonia			
Enterprise Zone (27)					
Indicator	Target		Outcome		Trigger Point
Developments coming			AMR No 1:	0	
forward within the			AMR No 2:	0	
Snowdonia Enterprise			AMR No 3:	0	
Zone Indicative Focus			AMR No 4:	0	
Area - Llanbedr					
Analysis					
No applications for development in the Llanbedr Enterprise Zone have been received during the					
period of the AMR.					
Action	Develop	ment plan po	licies are being	g implemented effec	ctively.

MF56c

Objective	Supporting a Sustain	upporting a Sustainable Rural Economy		
Key Policies		Related Policies		
Development Policy	27: Snowdonia			
Enterprise Zone (27)				
Indicator	Target	Outcome	Trigger Point	
Developments coming		AMR No 1: 0		
forward within the		AMR No 2: 0		
wider Snowdonia		AMR No 3: 0		
Enterprise Zone		AMR No 4: 0		
Indicative allocation -				
Llanbedr				
Analysis				

No applications for development in the wider Llanbedr Enterprise Zone allocation have been received					
during the period of the AMR.					
Action	Development plan policies are being implemented effectively				

MF56d

Objective	Supporting a Sustain	able Rural Economy		
Key Policies Development Policy Enterprise Zone (27)	27: Snowdonia	Related Policies		
Indicator	Target	Outcome	Trigger Point	
Developments coming		AMR No 1: 1		
forward within the		AMR No 2: 0		
Snowdonia Enterprise		AMR No 3: 1		
Zone allocation -		AMR No 4: 1		
Trawsfynydd				
Analysis				
One application for development within the Snowdonia Enterprise Zone was received during the period of the AMR. This was for a certificate of legality (proposed use) to lower the height of the two reactor buildings.				
Action	Development plan po	licies are being implemented effective	ctively.	

MF56e

Objective	Supporting a Sustain	able Rural Economy		
Key Policies		Related Policies		
Development Policy	27: Snowdonia			
Enterprise Zone (27)				
Indicator	Target	Outcome	Trigger Point	
Developments coming		AMR No 1: 0		
forward immediately		AMR No 2: 0		
adjacent to the		AMR No 3: 0		
Snowdonia Enterprise		AMR No 4: 0		
Zone allocation -				
Trawsfynydd				
Analysis				
No applications for development, immediately adjacent to the Trawsfynydd Enterprise Zone, have				
been received during the	ceived during the period of the AMR.			
Action	Development plan po	licies are being implemented effec	ctively.	

Objective	Supporting a Sustainable Rural Economy			
Key Policies Strategic Policy H: A Sustainable Rural Economy (H)		Related Policies		
Indicator	Target	Outcome		Trigger Point
Number of applications	Increase in number	AMR No 1:	1	
for appropriate live-	of appropriate	AMR No 2:	5	
work units	schemes approved	AMR No 3:	0	
		AMR No 4:	3	
Number of applications for home working				

Analysis

Three rural enterprise dwellings were permitted during the period 20212/223. These were for;

- Building a rural enterprise house and installing a septic tank near Llanegryn. The house will be linked to the running of the family farm
- Construction of a separate two-storey rural enterprise house in Dinas Mawddwy

Conversion of a traditional agricultural building into a rural enterprise dwelling and holiday accommodation, and related works near Aberangell.

Action Development plan policies are being implemented effectively.

MF58

Objective	Supporting a Sustainable Rural Economy			
Key Policies Strategic Policy I: Tourism		Related Policies Strategic Policy H: A Sustainable Rural Economy (H)		
Indicator	Target	Outcome		Trigger Point
Number of new or	Increase in number	AMR No 1:	Increase	
improved tourism	of appropriate	AMR No 2:	Increase	
facilities	schemes approved	AMR No 3:	Increase	
		AMR No 4:	Increase	
A se a leva ! a	,		•	

Anaiysis

22 applications, relating to tourism, were permitted during this annual monitoring period. These included developments such as;

- Applications for the development of Alternative Holiday Accommodation, mainly pods
- Change of land use and conversion of agricultural buildings for self-catering holiday accommodation
- Improving facilities such as children's play equipment, installing a floating pontoon, and demolishing a site facilities block and erecting a new site facilities building.
- An application was also granted to erect a flood protection wall along the North/North East border of Barmouth Bay Holiday Park near the Ysgeithin River.
- Included within the figure is the lawful use certificate permitted for locating two fixed caravans and three touring caravans on a site in Dyffryn Ardudwy..

Action Development plan policies are being implemented effectively.

MF58a

Objective	Supporting a Sustaina	able Rural Economy	
Key Policies		Related Policies	
Development Policy	28: New Serviced	Strategic Policy H: A Sustainat	ole Rural Economy
Accommodation (28) (H)			
		Strategic Policy I: Tourism	
		Development Ballov 20, Affordak	ala Havaina (20)
	- ·	Development Policy 30: Affordat	<u> </u>
Indicator	Target	Outcome	Trigger Point
New build serviced		AMR No 1: 0	Where proposals
accommodation		AMR No 2: 0	are on sites
permitted within or		AMR No 3: 0	required for local
adjacent to the main		AMR No 4: 0	affordable
built up areas of local			housing need and
service centres,			the scale and
service settlements			design of the
and secondary			development is
settlements			

		not compatible with the setting.
Analysis		

No applications for new build serviced accommodation were permitted within or adjacent to the main built up areas of local service centres, service settlements and secondary settlements within this monitoring period. However, an application was permitted for the placement of 3 glamping pods in the rear beer garden and the use of a former cellar/storage building to provide toilet/shower facilities for a Hotel in Harlech. This application was permitted on the basis that these pods would be subordinate to the main hotel and are not intended as self-contained units, and are therefore extended accommodation in close association with the Hotel. There was also an application for the demolition of the existing roof access terrace and the construction of a canopy to form a covered seating area in front of the hotel in Betws Y Coed. In addition, there was a Certificate of Lawful Use (Current Use) for locating 2 fixed caravans and 3 touring caravans, on hotel land in Dyffryn Ardudwy.

Action Development plan policies are being implemented effectively.

MF58b

Objective	Supporting a Sustaina	able Rural Eco	nomy	
Key Policies Development Policy 29: Alternative Holiday Accommodation (29)		Related Policies		
Indicator	Target	Outcome		Trigger Point
Number of small scale		AMR No 1:	5 applications	Where new sites
developments for		AMR No 2:	4 applications	are permitted
alternative		AMR No 3:	4 applications	which are not
accommodation		AMR No 4:	3 applications	linked to an
permitted				agricultural
				diversification
				scheme or an
				existing visitor
				attractions.
Analysis				

Three applications for small scale alternative accommodation developments were permitted during this monitoring period. These were;

- 6 pods at Llanrwst
- 6 pods at Llanrwst
- 6 pods at Betws y Coed
 3 pods in Harlech, however, this application was not assessed against Development Policy
 29. This application was permitted on the basis that these pods would be subordinate to the main hotel and are not intended as self-contained units, and are therefore extended accommodation in close contact with the Hotel.

Action

Development plan policies are being implemented effectively.

Objective Supporting a Sustaina	Supporting a Sustainable Rural Economy				
Key Policies	Related Policies				
Development Policy 22: Chalet and Static Caravan Sites (22)	Strategic Policy H: A Sustainable Rural Economy (H)				

	Strategic Policy I: Tourism Development Policy 2: Development and the Landscape			
Indicator	Target	Outcome		Trigger Point
Number of	All developments	AMR No 1:	1 application	1 development
developments that	proposal.	AMR No 2:	2 applications	failing to improve
improve the quality of		AMR No 3:	2 applications	quality/reduce
existing Chalet and		AMR No 4:	4 applications	impact on
Static Caravan sites				landscape for 3
and reduce its impact				consecutive
on the landscape.				years or 3
				developments
				failing in 1 year.

Analysis

Three applications were permitted during this monitoring period, which could result in the improvement of existing Chalet and Static Caravan sites and reduce its impact on the landscape.

One application was for erecting a flood defence wall to a height of 1.1 metres extending along the North/North-Eastern boundary of Barmouth Bay Holiday Park near the Ysgethin River. The second application was for the demolition of a site facilities block and the construction of a new site facilities building, the relocation and replacement of the calor gas compound with the installation of new tanks, 4 new service points, the installation of a new motor waste point. The third application was to build a Warden's kitchen/bathroom pod alongside the existing Warden's field. The fourth application granted during this monitoring period was for the installation of children's play equipment.

Action Development plan policies are being implemented effectively.

Objective	Supporting a Sustain	able Rural Eco	nomy	
Key Policies Development Policy 23: sites (23)	Related Policies Strategic Policy H: A Sustainable Rural Economy (H) Strategic Policy I: Tourism Development Policy 2: Development and the Landscape			
Indicator	Target	Outcome		Trigger Point
Number of developments that improve the quality of existing Touring and Camping Sites and reduce its impact on the landscape.	All developments proposal	AMR No 1: AMR No 2: AMR No 3: AMR No 4:	0 0 4 0	1 development failing to improve quality/reduce impact on landscape for 3 consecutive years or 3 developments failing in 1 year.
Analysis				
No applications were permitted for developments that improve the quality of the existing Touring and Camping Sites and reduce its impact on the landscape during this monitoring period				
Action	Development plan po	licies are being	g implemented effec	ctively.

Objective Supporting a Sustainable Rural Economy				
Key Policies Development Policy 22 Caravan Parks (22) Development Policy 23: sites (23)	Related Policies			
Indicator	Target	Outcome	Trigger Point	
Preparation and adoption of SPG on Chalet, Static and Touring Caravans and Camping Sites.	All developments proposal	AMR No 1: AMR No 2: AMR No 3: AMR No 4:	Completed Completed Completed Completed	1 development failing to improve quality/reduce impact on landscape for 3 consecutive years or 3 developments failing in 1 year.
Analysis				
SPG 8: Visitor Accommodation was formally adopted by Authority members on the 22 nd of January 2020 and is now a material planning consideration.				

MF62

Action

Objective	Supporting a Sustain	Supporting a Sustainable Rural Economy				
Key Policies		Related Policies				
Development Policy 24:	Retail (24)					
Indicator	Target	Outcome	Trigger Point			
New retail floor space	All developments	AMR No 1: 4	1 new			
within the main built up	proposal	AMR No 2: 0	development			
areas of Local Service		AMR No 3: 0	outside these			
Centres, Service Settlements and		AMR No 4: 0	areas for 3 consecutive			
Secondary			years or 3 new			
Settlements.			developments			
			outside these			
			areas in 1 year.			
Analysis						

Development plan policies are being implemented effectively.

There were no applications permitted for *new* retail (inc restaurants/cafes) floor space within the main built up areas of Local Service Centres, Service Settlements and Secondary Settlements during this period. Despite this, applications were permitted which resulted in an addition to existing retail/café facilities, for example;

- Creation of a new opening with double doors to the South gable wall, proposed external
 works to extend the height of the parapet attached to a 'modern' glass balustrade around the
 roof of the first floor level store, to form a terrace above the store with a patio door at the
 Spar Shop, Harlech.
- Construction of a side extension and a new building in the bin area in Siop Morfa, Harlech.
- Demolition of a side extension, erection of two double storey extensions on either side of the property, installation of external stairs and new signs at Abbasi's Restaurant, Betws y Coed.
- Installation of a catering cabin for a temporary period (until 31st December 2023) in Caffi Colwyn, Beddgelert
- Extension to the back and side of the existing cafe, Caffi Madlen, Betws y Coed

- Change of use from domestic outbuildings to a cafe (Use class A3) and associated soft play area for children in the Royal Oak, Betws y Coed
- A retrospective application to retain the raised terrace in front of the main entrance at the Lion hotel, Harlech.

• .

Action	In terms	of the	trigger	point,	development	plan	policies	are	being
	implemen	ited effe	ctively.						

MF63

Objective	Supporting a Sustainable Rural Economy				
Key Policies		Related Policies			
Development Policy 24:	Retail (24)				
Indicator	Target	Outcome		Trigger Point	
Number of new retail	All developments	AMR No 1:	n/a	1 new	
developments	proposal	AMR No 2:	n/a	development	
intended to serve a		AMR No 3:	n/a	outside these	
wider settlement		AMR No 4:	n/a	areas for 3	
catchment area limited				consecutive	
to Bala and Dolgellau.				years or 3 new	
				developments	
				outside these	
				areas in 1 year.	
Analysis					
There were no new retail developments intended to serve a wider settlement catchment area limited					
to Bala and Dolgellau during this monitoring period.					

Development plan policies are being implemented effectively.

MF64

Action

Objective	Supporting a Sustainable Rural Economy					
Key Policies		Related Poli	cies			
Development Policy 24:	Retail (24)					
Indicator	Target	Outcome		Trigger Point		
Number of new retail	All developments	AMR No 1:	1	1 new		
developments situated	proposal	AMR No 2:	0	development		
within the main retail		AMR No 3:	0	outside these		
area or within 300m of		AMR No 4:	0	areas for 3		
the town centre.				consecutive		
				years or 3 new		
				developments		
				outside these		
				areas in 1 year.		
Analysis						
There were no new reta				within 300m of the		
town centre of a Local Service Centre during this monitoring period.						
Action	Development plan policies are being implemented effectively.					

Objective	Supporting a Sustainable Rural Economy			
Key Policies		Related Poli		
Development Policy 24: Retail (24)				
Indicator	Target	Outcome Trigger Poir		
Vacant units in retail	Reduce or maintain	AMR No 1:	24	
areas	vacancy rate	AMR No 2:	36	
		AMR No 3:	34	
		AMR No 4:	28	

Analysis

According to the 2022 summer retail survey, there were 28 vacant units recorded within the five towns studied (Dolgellau, Bala, Betws y Coed, Harlech, Aberdyfi). This is lower than the 34 vacant units observed during the 2021 survey, and lower than the 36 observed during the 2020 survey.

The percentage of vacant units from the total of all units, per town was as following;

- Aberdyfi 2.6% (considerably less than last year 4.9%)
- Bala 5.5% (slightly more as last year 5.3%)
- Betws Y Coed 3.6% (same as last year 3.6%)
- Dolgellau 13.9% (less than the 16.7% last year)
- Harlech 15.4% (slightly less than the 15.6% last year)

The average vacancy % for the five towns within the Park was 8.2% (which is lower than last year's average percentage, which was 9.2%. This shows an decrease in the % of vacant units in all main settlements within the National Park (apart from Y Bala which saw a slight increase in the percentage of vacant units). This could possibly be due to a recovery from the early years of the Covid 19 pandemic, where many businesses had to close during this period. The end of large scale lockdowns, and the large scale vaccination of the public may have given added confidence to businesses during 2022/2023 compared to the previous time period of 2021/2022. An additional retail survey will be undertaken during the summer months of 2023 and reported on in next year's annual monitoring report.

Action Development plan policies are being implemented effectively.

MF66

Objective	Supporting a Sustainable Rural Economy					
Key Policies		Related Policies				
Development Policy 24:	Retail (24)					
Indicator	Target	Outcome Trigger Point				
Percentage of non-A1	Maintain rate within	AMR No 1:		Over 25% of non-		
retail uses in main	10-25% of existing	AMR No 2:		retail uses in main		
retail areas of Aberdyfi,	percentage (based	AMR No 3:		retail areas for 3		
Bala, Betws y Coed,	on retail units)	AMR No 4:		consecutive		
Dolgellau and Harlech				years.		
Analysis	Analysis					

The retail survey undertaken during the summer in 2022 indicated the following results in terms of A1 and non-A1 units:

- Aberdyfi: 42.9% of retail units in Aberdyfi were classed as being non A1 (46.2% last year)
- Bala: 39.9% of retail units in the Bala were classed as being non A1 (41.7% last year)
- Betws-Y-Coed: 34.0% of retail units in Betws were classed as being non A1 (32.1% last year)
- Dolgellau: 52.2% of retail units in Dolgellau were classed as being non A1 (48.4% last year)
- Harlech: 48.5% of retail units in Harlech were classed as being non A1 (53.8% last year)

Dolgellau was the main retail area with the highest percentage of non-A1 retail units (with 52.2%). The average percentage for non-A1 units within the five retail areas was 43.5%. The percentage for last year was 44.4%.

The figures presented in this indicator two years ago form the baseline for the non-A1 units percentages for future monitoring reports (by settlement). These will be assessed in future AMR's to ensure that they remain within 10-25% of these baseline percentages. The percentages presented this year are within the baseline percentages.

As noted at the beginning of the chapter, Welsh Government note that centres should now become places where a variety of retail, employment, commercial, community, leisure, health and public sector uses come together in a hub of activity to make them viable as go-to destinations once more. Primary retail areas and related policy will need to be considered further as part of the revision.

Action

Development plan policies are being implemented effectively.

Further research and action from this section:

- 6.20 Whilst it may not be within the next LDP's timescale, the 'Future Wales 2040' document highlights the real possibility of a Small Modular Reactor (SMR) being located at Trawsfynydd. It will be important for the Authority to be involved in future discussions about the possibility of the SMR being located in Trawsfynydd and its implications for the National Park. Current ELDP policies recognise that this site could accept low carbon energy businesses and energy generation technologies, provided there are no negative effects on the landscape.
- 6.21 As a result of the Pandemic we have seen a significant increase in the number of people working from home, particularly in the office-based sectors of the economy. Even when all the restrictions are lifted, this is likely to affect where people work in the long term. LDP review will need to consider the implications of more people working from home in the long term.
- 6.22 As part of the future LDP amendment the Authority will need to work with neighbouring planning authorities to re-examine economic forecasts and update the Employment Land Review to ensure that the supply of land for employment is adequate and fit for the future. Employment allocations will need to be reviewed and, where change is needed, this should be to the best use of land for placemaking. This may mean sites with good public and active travel links being designated for other mixed uses. It may also mean surplus unsustainable sites are removed from development plans altogether. Work has begun on a collaborative study (between Snowdonia National Park, Gwynedd Council and Anglesey Council) to look at reviewing and assessing the employment land provision to assist in forming the evidence base for the Eryri Local Development Plan.
- 6.23 Retail assessments in Local Development Plans will be replaced by Town Centre Assessments. They should no longer look at retail need alone but encapsulate a wider array of use requirements, particularly in the employment, leisure and public service sectors. This will have implications for the plan amendment and also towards the designation of retail areas within the five main towns of the National Park. It may be that our monitoring framework in terms of employment and retail purposes will be different due to the change in policy from Welsh Government (for example more focus on reducing vacant units and less focus on A1/Non A1 uses breakdowns).
- 6.24 The document 'Building Better Places the Planning System Delivering Resilient and Brighter Futures' highlights the need for Town Centres to become places where a variety of retail, employment, commercial, community, leisure, health and public sector uses come together in a hub of activity to make them viable as go-to destinations once more. Flexible, local co-working spaces could also be a crucial new element to increase space to work
- 6.25 The uncertain future of the agricultural sector following Brexit and changes to the payment regime and their impact on communities within the National Park will need to be kept under review. These are likely to lead to pressure to diversify and pressure to be more productive on improved land. It is felt that the LDP's current policies facilitate agricultural diversification schemes. Diversification methods that are likely to come forward in Eryri in the future are: alternative tourism accommodation, conversion of buildings to alternative uses, more local food production, (possibly food processing units, farm shops, abattoir), chicken sheds, dairy sheds / parlours, renewable energy, wind, water, solar. These methods are currently assessed in accordance with adopted policies.

6.26	Further work is needed to investigate the effects of campervans on the Park and how the associated problems can be tackled. The Authority will need to consider if a change of policy can address the issue positively whilst not harming the Special Qualities of the National Park.

7 PROMOTING ACCESSIBILITY AND INCLUSION

This section delivers a response to the following objectives:

Encourage new development to locations that reduce the need to travel with reasonable access to community services and facilities and sustainable modes of travel.

Support initiatives that are aimed at encouraging the use of sustainable modes of travel.

Accessibility

7.1 No new footpaths granted permission during this monitoring period.

Telecommunications

7.2 Three applications were approved for new, replacement, upgrading or developing telecommunication equipment at new and existing sites. The policy condition giving a ten-year temporary consent was removed following the review of the ELDP, with each case to be assessed on its own merits. A Supplementary Planning Guidance has been prepared and was adopted during Autumn 2021. Further details on this SPG can be found at the end of this chapter.

Visitor Traffic and Car Parking

- 7.3 Following the relaxation of Covid-19 restriction, the summer of 2020 saw high numbers of visitors to the National Park, with more taking holidays within the UK. This led to serious parking problems in popular walking areas such as around Snowdon and the Ogwen Valley, with large numbers of cars parking illegally along the highways. A campaign by the National Park Authority, Local Authorities and the Police, involving publicity and increased enforcement on the highway did reduce the problem. The National Park Authority introduced a pre-booking system for the Pen y Pass car park and sought to promote use of park and ride services.
- 7.4 The Authority has been looking into the parking situation for some time, and in 2020, Martin Higgitt Associates were commissioned by the Yr Wyddfa Partnership to undertake a review of transport and parking issues affecting Yr Wyddfa and Ogwen areas.
- 7.5 The aim of this review is to develop a strategy for managing access and parking around Yr Wyddfa and the Ogwen Valley in a way that supports the Partnership's long-term vision for Yr Wyddfa, as well as the National Park's broader purposes and duty of protecting the landscape, promoting the understanding and enjoyment of the area, and supporting the economic and social wellbeing of local communities. The report identified a range of issues that lead us to the current situation which is undermining the core purposes and duties of the National Park. Pressure on accessing these sites by car is affecting the ability to conserve and enhance the beauty of the designated landscape and Yr Wyddfa Partnership's objectives for management of the area. Car-dependency is undermining the ability of sections of the public to access and enjoy the landscape.
- 7.6 Visitor numbers and travel patterns are negatively impacting on daily lives of communities, whilst failing to capture the potential economic benefit for the local

economy and businesses. The report's recommendations are that a Sustainable Tourism model be adopted and provides options to achieve and implement this aim. The proposals outline how traffic, pollution and noise could be greatly reduced in the inner area during high season, whilst vastly improving the visitor experience. This Sustainable Tourism Approach would transform how the area functions and is perceived as a destination. The approach is underpinned by integration, provision of new services and a re-scaling of existing services. Enabling such progressive delivery requires appropriate governance structures and a re-think of the economic model in which services are provided. A new governance model is recommended which is an opportunity for the area, and Wales in general, to be pioneering.

- 7.7 The proposals present a long-term aim for sustainable traffic management. Stakeholders have formed a delivery group, with Transport for Wales playing a prominent role, due to the links with the North Wales Metro. The North Wales Metro Programme seeks to transform rail, bus and active travel services across North Wales to make it easier and faster to travel across North Wales and build better connections with the Northwest of England.
- 7.8 The current ELDP policy on parking, Development Policy 25, supports new visitor car parks if they are an integral part of a proposed traffic management plan. This gives flexibility to be able to accept schemes such as the Yr Wyddfa / Ogwen transport plan under the policy. Consideration can be given as to whether a specific direction for the plan and parking / traffic situation is required in the next LDP
- 7.9 Transport for Wales have produced an Active Travel Plan for Snowdonia; which will be used alongside those produced by Gwynedd and Conwy Councils.
- 7.10 The Welsh Government have established a commission which will undertake a year-long review to develop recommendations for road, rail, bus and active travel across the whole of north Wales. The review will be led by Lord Burns.

MF67

Objective	Promoting Accessibili	ty and Inclusio	n		
Key Policies		Related Poli	cies		
Strategic Policy L: Acces	ssibility and Transport				
(L)					
Indicator	Target	Outcome		Trigger Point	
Number of	Increase in number	AMR No 1:		Failure to	
developments with		AMR No 2:		deliver	
access to footpaths,		AMR No 3:			
cycle paths and public		AMR No 4:			
transport					
Analysis					
As has been the case in previous years the vast majority of applications permitted during this period					
have had access to sustainable transport links					
Action	Development plan po	licies are being	g implemented effecti	ively	

MF68

Objective	Promoting Accessibility and Inclusion					
Key Policies		Related Policies				
Strategic Policy L: Acces	ssibility and Transport					
(L)						
Indicator	Target	Outcome	Trigger Point			
Number of	Increase in number	AMR No 1:	Failure to			
developments with		AMR No 2:	deliver			
access to public		AMR No 3:				
transport		AMR No 4:]			
Analysis						
22 out of 33 (66%) new	developments were w	vithin 0.5km of a bus stop, and 25 of	of the 33 (75.7%)			
were within 1.5km of a bus stop. 14 of the 33 (42%) were also within 1.5km of a train station.						
As in previous years, the majority of new developments have some access to public transport.						
Action	Development plan	policies are being implemented e	effectively			

MF69

Objective	Promoting Accessibility and Inclusion				
Key Policies Strategic Policy L: Acces	esibility and Transport	Related Poli	cies		
(L)	ssibility and Transport				
Indicator	Target	Outcome		Trigger Point	
No significant harm	All development	AMR No 1:	1	Significant harm	
from road network	proposals	AMR No 2:	0	arising from 1	
changes		AMR No 3:	0	development for	
		AMR No 4:	0	3 consecutive	
				years or	
				significant harm	
				arising from 3	
				developments	
				in 1 year.	
Analysis					
No new applications wer	e granted planning per	mission during	this monitoring period	d, in terms of road	
network changes.					
Action	Development plan po	licies are being	g implemented effecti	vely	

MF70

Objective	Promoting Accessibil	ity and Inclusio	n			
Key Policies Development Policy 25 (25)	: Visitor Car Parking	Related Poli	cies			
Indicator	Target	Outcome		Trigger Point		
New visitor car parks focussed in Local Service Centres		AMR No 1: AMR No 2: AMR No 3: AMR No 4:	0 0 0 0	1 development outside Local Service Centres unless part of a planned traffic management scheme or an integral part of a new or extended visitor attraction for 3 consecutive years or 3 developments outside these areas in 1 year		
	Analysis					
No new visitor car parks	were permitted in Loca	al Service Cen	tres during the period	of the AMR.		
Action	Development plan po	licies are being	g implemented effecti	ively		

MF71

Objective	Promoting Accessibili	ity and Inclusio	n	
Key Policies Development Policy 25. (25)	: Visitor Car Parking	Related Poli	cies	
Indicator	Target	Outcome		Trigger Point
New visitor car parks		AMR No 1:	0	Failure to
outside Local Service	•	AMR No 2:	0	deliver
Centres	an integral part of a	AMR No 3:	0	
	planned traffic management scheme or an integral part of a new or extended visitor attraction that gives precedence to sustainable transport	AMR No 4:	0	

No new visitor car parks were permitted outside Local Service Centres during the AMR period.

One application relating to car parks (outside local service centres) was permitted during this monitoring period. This was a car park for 11 cars in Abergwyngregyn. It is a car park for the residents of adjacent houses, not for visitors.

'Martin Higgitt Associates' were commissioned by the Yr Wyddfa Partnership to undertake a review of transport and parking issues affecting Yr Wyddfa and Ogwen. The aim of the review is to develop a strategy for managing access and parking around Yr Wyddfa and the Ogwen Valley in a way that supports the Partnership's long-term vision for Yr Wyddfa, as well as the National Park's broader purposes and duty of protecting the landscape, promoting the understanding and enjoyment of the

area, and supporting the economic and social wellbeing of local communities. The outcome of the review will need to be taken into consideration in any future review of the LDP.

MF72

Objective	Promoting Accessibili	ity and Inclusion	on		
Key Policies		Related Poli	cies		
Strategic Policy L: Acces	ssibility and Transport	Development	t Policy 21: Tourism	and Recreation	
(L)		(21)			
Indicator	Target	Outcome		Trigger Point	
Monitor any land use		AMR No 1:	n/a		
implications from the		AMR No 2:	n/a		
Authority's Recreation		AMR No 3:	n/a		
Strategy		AMR No 4:			
Analysis					
In terms of the Authority's Recreation Strategy (2012-2017), this is currently being reviewed with a					
newly adopted version potentially available during the next monitoring period.					
Action	Policies of accessibili	ty and inclusio	n are effective.		

MF73

Objective	Promoting Accessibilit	y and Inclusion			
Key Policies		Related Policies	s		
Development Policy 26	: Telecommunications				
(26)					
Indicator	Target	Outcome		Trigger Point	t
Monitor the number of	All development	AMR No 1: 5		Failure	to
telecommunication	proposals	AMR No 2: 2		deliver	
developments that do		AMR No 3: 9			
not harm the visual		AMR No 4: 3			
appearance and					
character of the area					
Analysis					

Three applications were approved (permitted or prior approval) for either new, replacement or the upgrading of telecommunication equipment at new and existing sites. These were for;

- Installation of a 40m high lattice telecommunications mast with associated antennas, dishes, weather cover and equipment cabinets within a fenced compound. Infilling an area between a forestry track and a compound with stones, Rhosygwaliau.Advance notice under Part 24 of the Town and Country Planning Act (General and Permitted Developments) Order 1995 to erect a 15m high pole clad in wood which would support 3 antennas and 2 dish antennas together with equipment cupboards on the ground and the ancillary developments, Ogwen Car Park, Nant Ffrancon
- Installation of a 20m high monopole mast with 3 antennas, 3 equipment cabins and ancillary development, Garndolbenmaen.

A Supplementary Planning Guidance for Telecommunication developments was adopted during the Autumn of 2021.

This SPG seeks to provide detailed guidance about the manner in which the Planning Authority will deal with telecommunication and mast development and will provide support for case officers. The

SPG will	also	provide	guidance	to	assist	developers	submitting	planning	and	prior	approval
application	ns.										

Action

Development plan policies are being implemented effectively

Further research and consideration to inform amendments to the Eryri LDP

- 7.11 A new SPG regarding telecommunications developments was adopted during this annual monitoring report period. This SPG seeks to provide detailed guidance about the manner in which the Planning Authority will deal with telecommunication and mast development and will provide support for case officers. The SPG also provides guidance to assist developers submitting planning and prior approval applications. The SPG was also completed in order to provide an answer to the increasing demand and applications for Telecommunications developments that the National Park has seen in recent years, mainly this monitoring period (and is likely to remain high for the next monitoring period). This is due to a campaign to improve the connectivity in rural areas within the UK which comes under the Shared Rural Network scheme. Throughout the UK (on behalf of EE, O2, Three and Vodafone) the project aims to provide coverage to an additional 280,000 premises and for an additional 16,000km of road. It is also aimed to improve geographic coverage within UK National Parks, from the current levels of 41%, to 74%. This ultimately results in applications being brought forward and submitted within Snowdonia National Park and the SPG will help provide guidance to ensure that the developments are in the best locations possible and to avoid any adverse effects on the landscape, whilst also securing economic and social need. This may also provide some implications for the plan review, and the review of the telecommunications policy, however the protection and emphasis on the environment will always remain the priority.
- 7.12 Consideration will need to be given in the future LDPto any land use implications resulting from the findings and implementation of parking and traffic solutions derived from the Higgit Report, and the actions taken by the Delivery Group The role of Active Travel should also be given prominence in the review, with consideration given to Active Travel Plans.

APPENDIX 1 Sustainability Appraisal Monitoring Framework

This year's report contains 2020/2021, 2021/2022 and 2022/23 data for comparative purposes.

	SA Objective	Monitoring Indica	Data Source	Analysis
1	Manage the effects of climate change through mitigation and adaptation	energy (solar, domestic wind and hydro) project planning permissions granted against planning	SNPA	<u>2020/21</u> Of all the planning permissions granted during this period, 0% have been for Hydro. 0% for Solar, 1% for other renewable energy schemes. Through planning policies in the LDP, the Authority supports small-scale domestic renewable energy applications. The Authority granted all 3 applications received for 'other' renewable energy schemes. These included an air-source heat pump,a biomass boiler and a conversion to accommodate a biomass boiler.
			<u>2021/22</u> Of all the planning permissions granted during this period, 0% have been for Hydro. 0% for Solar, 1% for other renewable energy schemes. Through planning policies in the LDP, the Authority supports small-scale domestic renewable energy applications. The Authority granted all 4 applications received for 'other' renewable energy schemes. These included three air-source heat pumps, and one biomass boiler.	
			2022/2023 Of all the planning permissions granted during this period, 0 were for Hydro, 8 (3%) for Solar and 3 (1%) for other renewable energy schemes. Through planning policies in the LDP, the Authority supports small scale domestic renewable energy applications. The Authority granted all 3 applications received for 'other' renewable energy schemes. These included three ground source heat pumps, and one air source heat pump.	
2	Ensure that the location and design of new	Number of planning permissions contrary to NRW advice on flooding.	NRW	2020/21 During this monitoring period, no planning application was permitted contrary to NRW advice on flooding.
	developme nt is acceptable			2021/2022 During this monitoring period, no planning application was permitted contrary to NRW advice on flooding.
	in terms of the potential consequen ces of			2022/2023 During this monitoring period, no planning application was permitted contrary to NRW advice on flooding.
	flooding	— ·		2020/2021 From 7 January 2019, Sustainable Drainage Systems (SuDS) for surface water will be required on all new developments of more than one dwelling house or where the building area is 100m² or more. SuDS on new developments must be designed and constructed in accordance with the Statutory SuDS Standards published by the Welsh Ministers and SuDS Plans must be approved by the local authority performing its SAB role, before the construction work begins.

		ratio of total planning permissions granted.		2021/2022 From 7 January 2019, Sustainable Drainage Systems (SuDS) for surface water will be required on all new developments of more than one dwelling house or where the building area is 100m² or more. SuDS on new developments must be designed and constructed in accordance with the Statutory SuDS Standards published by the Welsh Ministers and SuDS Plans must be approved by the local authority performing its SAB role, before the construction work begins. 2022/ 2023 No information for monitoring this indicator.
3	Promote the use of sustainable locally sourced material including energy	Number and type of renewable energy schemes with planning permission per annum.	SNPA	 2020/2021 Of the 5 applications received for renewable energy between 2020 and 2021, the authority granted permission to 4. One application for a 600kw Hydro Electricity Scheme was withdrawn. Those granted permission included a solar panel array, a biomass boiler and an air source heat pump. Through planning policies in the LDP, the Authority supports small scale domestic renewable energy applications. 2021/2022 Of the 5 applications received for renewable energy between 2021 and 2022, the authority granted permission to 5. Those granted permission included a biomass boiler, two air source heat pumps and the redirection of a sluice on a hydroelectric scheme. Through planning policies in the LDP, the Authority supports small scale
				domestic renewable energy applications. 2022/ 2023 Of the 11 applications received for renewable energy between 2022 and 2023, the authority granted permission to 11. Those granted permission included 7 applications for solar panels (or developments including solar panels) and an air source heat pump. Through planning policies in the LDP, the Authority supports small scale domestic renewable energy applications.
		Number of developments granted planning permission achieving green design awards, as a percentage of the total number of planning applications granted each year.	SNPA	2020/2021 This is not an indicator that can be easily monitored by the Authority. The Authority will report on any green design awards of which it becomes aware. 2021/2022 No new information. 2022/2023 No new information
4	Promote the use of sustainable transport modes and reduce the impact of cars, road	Distance of new developments from a public transport service.	SNPA	2020/2021 60 out of 99 new developments were within 0.5km of a bus stop, while 87 of 99 were within 1.5km of a bus stop. 39 out of 99 were also within 1.5km of a train station. 2021/2022 30 out of 64 new developments were within 0.5km of a bus stop, while 52 out of 64 were within 1.5km of a bus stop. 19 out of 64 were also within 1.5km of a train station. 2022/2023 22 out of 33 new developments were within 0.5km of a bus stop, and 25 of the 33 were within 1.5km of a bus stop. 14 of the 33 were also within 1.5km of a train station.

froight and			2020/2024 No now information						
	Journey to work by mode	Census							
6			2022/2023						
			Method of travel to workplace	Erv	vri		Wa	ales	
				number		% nu	mber	%	
			Total: All usual residents aged						
				3,502	3′	1.2 35	0,470	25.6	
				0	1		505	0.0	
			Driving a car or vari	0,000	- 00	7.7	2,021	30.3	
			Passenger in a car or van	362		3.2 6	6.045	4.8	
			On foot	978	8			7.1	
			Other method of travel to work	97	(0.9 1	1,702	0.9	
	Average distance	Census							
	travelled to work								
			2022/2023						
			Distance travelled to work	Fryri			Wale	26	
			Distance havened to work	y	1		wait	,3	
					0.1			0,4	
				number	%	number		%	
			Total: All usual residents aged						
			16 years and over in						
			employment the week before the		100.	1,368,44			
			census	11,222	0	9		100.0	
			Less than 2km	1,124	10.0	158,919		11.6	
	freight and infrastructur e	Average distance	Average distance Census	infrastructure 2021/2022 No new information 2022/2023	Method of travel to workplace	Method of travel to workplace	2021/2022 No new information 2022/2023	Method of travel to workplace	Method of travel to workplace Eryri Wales

	1		1					.	
				2km to less than 5km	579	5.2	163,384	11.9	
				5km to less than 10km	794	7.1	174,625	12.8	
				10km to less than 20km	1,068	9.5	174,245	12.7	
				20km to less than 30km	769	6.9	75,403	5.5	
				30km to less than 40km	410	3.7	31,059	2.3	
				40km to less than 60km	468	4.2	22,351	1.6	
				60km and over	469	4.2	27,546	2.0	
				Works mainly from home	3,502	31.2	350,470	25.6	
				Works mainly at an offshore installation, in no fixed place, or outside the UK	2,039	18.2	190,447	13.9	
		Number of bus services running in the National Park	SNPA, Gwynedd, Conwy	2020/2021 No new information 2021/2022 No new information 2022/2023 No new information					
5	Protect and enhance landscape character and quality	Quantity of Outstanding and High value landscape as defined under LANDMAP's five aspects: cultural, geological, landscape habitat and visual and sensory.	SNPA CCW	Visual and Sensory - 54.89 High or Outstanding Cultural - 96.0% (48 out of Outstanding Geological - 93.9% (107 or or Outstanding Historic - 89.3% (134 out of Outstanding Historic - 89.3% (134 out of Outstanding Landscape Habitats - 38.99 as High or Outstanding. 2021/2022 No change	lassified as High or k were classified as High classified as High or				
		Number of planning applications granted permission in areas of outstanding and high	LANDMAP	-					

		value as defined by LANDMAP. Extent of tranquil areas in	SNPA	 Geological – 15 in High and 67 in Exception areas Historic - 34 in High and 51 in Outstanding areas Landscape Habitats - 11 in High and 16 in Outstanding areas 2021/2022 The number of new planning applications for the areas defined under LANDMAP is as follows; Visual and Sensory - 151 in High and 16 in Outstanding areas Cultural - 117 in High and 157 in Outstanding areas Geological – 35 in High and 244 in Outstanding areas Historical - 115 in High and 118 in Outstanding areas Landscape habitats - 28 in High and 33 in Outstanding areas 2022/2023 No new information 2020/2021 No change
		the National Park		2021/2022 No change 2022/2023 No new information
6	Protect and	Air pollutant levels in the	Gwynedd	2020/2021 No new information.
	enhance air quality	National Park – based upon Air Quality Review	w Councils	2021/2022 No new information
		and Assessments for Gwynedd and Conwy.		2022/2023 No new information
7	Conserve	Number of planning	SNPA	2020/2021 No new information
	the quality of soils	applications which		2021/2022 No new information.
	through reducing	include site remediation and the area of land remediated.		2022/2023 No new information.
	contaminati on and protecting	Percentage of new developments granted		2020/2021 The number of new housing units that were given permission on previously developed land during the period of this AMR is 16/34, which is 47%
	soil function	planning permission on		2021/2022 The number of new housing units that were given permission on previously developed land during the period of this AMR is 9/9, which is 100%

		previously developed land.		2022/2023 The number of new housing units that were given permission on previously developed land during the period of this AMR is 8/14, which is 57%.
8	Safeguard National Park geology and geomorphol ogy	The condition of RIGS in the National Park.		2020/2021 RIGS were designated as Regionally Important Geological / Geomorphological Sites in the UK Nature Conservancy's "Earth Science Conservation in Great Britain: A Strategy" (1990), as they are of a standard worth recognizing and protecting as non-statutory sites, to complement the SSSI and the GNC under statutory protection. RIGS sites in Wales are now known as Regional Biodiversity Sites. Natural Resources Wales has contributed to the all-Wales audit of RIGS through financial and technical support. The audit, which began in 2003, is the first comprehensive national assessment of second tier sites in Wales. It was largely carried out by the local RIGS groups and NRW Earth Scientists with the majority of funding coming from the Aggregate Levy Sustainability Fund, but with a financial contribution from NRW to the project in North Wales. The audit led to the standardization of site documentation, the digitization of site boundaries to a common format and ensuring that the landowners and planning authorities are informed about the RIGS. A major input from NRW was the development of a GIS database for the project where all of the approximately 600 sites registered to date were digitized by NRW. NRW currently maintains these GIS data. Currently, there are 47 RIGS in the National Park. 2021/2022 No change. Difficult to collect the information in order to monitor this indicator.
9a	Protect and enhance biodiversity	Condition of Designated sites including SPAs, SACs, Ramsar, SSSI, NNR, LNR.	SNPA NRW	2020/2021 This information was not received by NRW for this monitoring period. 2021/2022 This information was not received by NRW for this monitoring period 2022/2023 No new information.
9b	Protect and enhance biodiversity	Condition and status of LBAP species and habitats.		2020/2021 No new information. 2021/2022 No new information. 2022/2023 No new information.

Protect and	Number of planning		2020/2021 No new informat	tion.				
			2021/2022 No new informat	tion.				
2.00	habitats		2022/2023 No new information.					
Protect and enhance biodiversity	Number of planning applications resulting in the loss of hedgerows and field boundaries (where this occurs the length of loss of details about species should be collated).		2018/2019 Hedge planting schemes – 39 schemes resulted in 11,308 metres of 79,156 hedgerows being planted. There has been an increase in the number of hedge planting schemes due to the increase in the source of funding for this work, such as Sustainable Management Scheme (SMS) Eden Grants, Young Farmers SMS, Woodland Park Scheme, National Grid Maentwrog West Landscape Enhancement Initiative (LEI), National Grid Maentwrog East LEI, and National Grid Traditional Boundaries LEI. Planted woodlands – 2.81ha of 4,496 woodland re-planted after 16 schemes. 2022/2023 No new information					
Value and protect and enhance the historic environmen t including built heritage, archaeolog y and historic landscape	Condition of Conservation Areas and the extent to which new development is consistent with the Conservation Area Management Plans.	SNPA Cadw Gwynedd Archaeolog ical	2020/2021 No new information 2021/2022 As the Conservation Area assessments and management plans have not yet been completed, it is difficult to determine whether conservation areas have been enhanced by development proposals. Retention and enhancement of conservation areas were considered as part of the decision making process. 2022/23 No new information					
	Condition of Scheduled Ancient Monuments.	CADW	2020/2021 Data provided by Cadw during 2021 shows the following: 286 of the 377 Scheduled Monuments in the Park have been visited during the current (5th) round of visi started on 01/04/2011: Condition Number of sites % Improved 19 5 Stable 248 66					
	Value and protect and enhance the historic environmen t including built heritage, archaeolog y and historic landscape Value and protect and enhance the historic environmen t including built heritage, archaeolog	enhance biodiversity Protect and enhance biodiversity Number of planning applications resulting in the loss of hedgerows and field boundaries (where this occurs the length of loss of details about species should be collated). Value and protect and enhance the historic environmen t including built heritage, archaeolog y and historic landscape Value and protect and enhance the historic environmen t including built heritage, archaeolog y and historic landscape Value and protect and enhance the historic environmen t including built heritage, archaeolog built heritage, archaeolog	enhance biodiversity Protect and enhance biodiversity Protect and enhance biodiversity Value and protect and enhance the historic environmen t including built heritage, archaeolog to the including built heritage, archaeolog biolit heritage, archaeolog built heritage, archaeolog archaeolog built heritage, archaeolog	enhance biodiversity Protect and enhance biodiversity Protect and enhance biodiversity Protect and enhance biodiversity Number of planning applications resulting in the loss of hedgerows and field boundaries (where this occurs the length of loss of details about species should be collated). Value and protect and enhance the historic environmen t including built heritage, archaeolog v and historic environmen t including built heritage, archaeolog v and limited to the historic environmen t including built heritage, archaeolog v and limited to the historic environmen t including built heritage, archaeolog v and v a	enhance biodiversity permissions affecting LBAP species and habitats permissions affecting LBAP species and habitats permissions affecting LBAP species and habitats permissions affecting applications resulting in the loss of hedgerows and field boundaries (where this occurs the length of loss of details about species should be collated). Value and protect and enhance the historic environment including built heritage, archaeolog vivale and protect and enhance the historic environment in including built heritage, archaeolog vivale and protect and enhance the historic environment in including built heritage, archaeolog vivale and protect and enhance the historic environment in including built heritage, archaeolog vivale and protect and enhance the historic environment including built heritage, archaeolog vivale and protect and enhance the historic environment including built heritage, archaeolog vivale and protect and enhance the historic environment including built heritage, archaeolog vivale and protect and enhance the historic environment including built heritage, archaeolog vivale and protect and enhance the historic environment including built heritage, archaeolog vivale and protect and enhance the historic environment including built heritage, archaeolog vivale and protect and enhance the historic environment including built heritage, archaeolog vivale and protect and enhance the historic environment including built heritage, archaeolog vivale and protect and enhance the historic environment including built heritage, archaeolog vivale and protect and enhance the historic environment including built heritage, archaeolog vivale and protect and enhance the historic environment including built heritage, archaeolog vivale and protect and enhance the historic environment including built heritage, archaeolog vivale and protect and enhance the historic environment to constitute the protect and enhance the historic environment to constitute the protect and enhance the historic environment to constitute the protect a	permissions affecting IBAP species and habitats Protect and enhance biodiversity with a label and enhance biodiversity and enhance biodiversity with eloss of hedgerows and field boundaries (where this occurs the length of loss of details about species should be collated). Value and protect and enhance the historic environment including built heritage, archaeolog of the first page of th		

historic landscape	Worsened	110	2	9	
					_
	Monuments at Risk lev	vels (MaR):	130		
		Medium	125		
		High	31 (2 x High Immediate, 29 x Hi	gh)	
	MaR levels:	i al a matifi a la la discre	and and honoring subject and honoring a service	_ :	h
	High – Immediate: Activimmediate mitigation a High: Active identifiable require repair and implementation Low: The monument a	and implementation of threat or threat or threat or the fiable threat or the fiable threat or the fiable threat or the fiable threat are and any threat are on provides the movere not assessed.	eat or threats, which are having a severent of a long-term management plan. s, which are or have the potential to interpreterm management plan reats, which are endangering the long-term management plan. It is being managed effectively. The street data on the condition of all medianing the 4th round (2002-2011), the street is a severe management plan.	mpact severely -term preserva	upon the monumer tion of the monumer the ENPA. Monumen
	High – Immediate: Activimmediate mitigation a High: Active identifiable require repair and implementation Low: The monument at Risk levels for sites with mediate: Active identification at Risk levels for sites with mediate and mediate at Risk levels for sites with mediate and mediate at Risk levels for sites with mediate and mediate at Risk levels for sites with mediate and mediate and mediate and mediate at Risk levels for sites with mediate and mediate at Risk levels for sites with mediate and mediate at Risk levels for sites with mediate and mediate at Risk levels for sites with mediate and mediate at Risk levels for sites with mediate at Risk levels for sites with mediate and mediate at Risk levels for sites with mediate at Risk levels for	and implementation of threat or threat or threat or the fiable threat or the fiable threat or the fiable threat or the fiable threat are and any threat are on provides the movere not assessed.	n of a long-term management plan. s, which are or have the potential to in ong-term management plan reats, which are endangering the long- nanagement plan. be being managed effectively. nost recent data on the condition of all m	mpact severely -term preserva	upon the monumer tion of the monumer the ENPA. Monumen
	High – Immediate: Activ immediate mitigation a High: Active identifiable require repair and implementation. Active identification is a management of the following information at Risk levels for sites we to the "condition trend"	and implementation of threat or threat or threat or the fiable threat or the fiable threat or the fiable threat or the fiable threat are and any threat are on provides the movere not assessed.	n of a long-term management plan. s, which are or have the potential to in ong-term management plan reats, which are endangering the long-teats, which are endangering the long-teats are the long-teats ar	mpact severely term preserva nonuments in the refore, this data	upon the monumer tion of the monumer the ENPA. Monumen
	High – Immediate: Activimmediate mitigation a High: Active identifiable require repair and implementation. Active identifiable require implementation. Low: The monument at The following information at Risk levels for sites we to the "condition trend".	and implementation of threat or threat or threat or the fiable threat or the fiable threat or the fiable threat or the fiable threat are and any threat are on provides the movere not assessed.	n of a long-term management plan. s, which are or have the potential to incong-term management plan reats, which are endangering the long- nanagement plan. be being managed effectively. nost recent data on the condition of all mediduring the 4th round (2002-2011), the	npact severely term preserva nonuments in the refore, this data	upon the monumer tion of the monumer the ENPA. Monumen

Condition	Number of sites	%	
Improved	17	5	
Stable	186	57	
Worsened	123	38	

Monuments at Risk levels (MaR):):

Low	148
Medium	152
High	26 (2x Uchel Ar Unwaith, 24x Uchel)

MaR levels:

High – Immediate: Active identifiable threat or threats, having a serious impact on the monument, requiring immediate mitigation measures and implementation of a long-term management plan.

High: Active identifiable threat or threats, which, or could, seriously affect the monument, requiring repair and implementation of a long-term management plan

Medium: An active identifiable threat or threats, endangering the long-term conservation of the monument, requiring the implementation of a long-term management plan.

Low: The monument and any threat are effectively managed.

The following information provides the latest data on the condition of all the monuments in ENPA. Monuments at Risk levels were not assessed for sites during the 4th round (2002-2011), therefore, this data is provided in relation to the "condition trend".

Condition	Number of sites	%
Improved	24	6
Stable	212	56
Worsened	141	38

2022/2023 Data provided by Cadw during 2023 shows the following: 376 of the 377 Scheduled Monuments in the Park were visited during the current (6th) round of visits, which began on 01/04/2011

Condition	Number of sites	%
Improved	24	6
Stable	211	56
Worsened	141	38

Monuments at Risk levels (MaR):

Low	172
Medium	181
High	23 (1x High Immediate, 22x High)

MaR levels:

High – Immediate: Active identifiable threat or threats, having a serious impact on the monument, requiring immediate mitigation measures and implementation of a long-term management plan.

High: Active identifiable threat or threats, which, or could, seriously affect the monument, requiring repair and implementation of a long-term management plan

Medium: An active identifiable threat or threats, endangering the long-term conservation of the monument, requiring the implementation of a long-term management plan.

Low: The monument and any threat are effectively managed.

The following information provides the latest data on the condition of all the monuments in ENPA. Monuments at Risk levels were not assessed for sites during the 4th round (2002-2011), therefore, this data is provided in relation to the "condition trend".

					Condition	Number of sites	%	
					Improved	24	6	
					Stable	212	56	
					Worsened	141	38	
100	Value and protect and enhance the historic environmen t including built heritage, archaeolog y and historic landscape	Number of Buildings at risk	Listed	SNPA	2021/2022 No new information. 2022/2023 No new information.			

12	Conserve, promote and enhance Snowdonia's cultural heritage and the Welsh	Percentage of Welsh speakers in the National Park and their distribution	SNPA and Census	2020/2021 No new information 2021/2022 No new information, an update widata is available. 2022/2023 49.2% of Eryri residents (aged 3 or over) ca (14.2%) and Conwy (20.2%), but lower than Gwynedd (58) Wards 2022	an read, speak and write in Welsh. This figure is	
	language			Betws-y-Coed and Trefriw Bryn (Conwy) Caerhun Conwy Pandy Penmaenmawr Uwch Conwy Aberdyfi	Total 99 710 37. 710 37. 720 30. 720 30. 720 34. 969 23. 784 54. 320 32.	1 9 5 7 3

Abermaw	646	30.8
Arllechwedd	895	47.2
Arthog and Llangelynnin	464	29.2
Bowydd and Rhiw	1,127	65.6
Brithdir and Llanfachreth/Ganllwyd/Llanelltyd	728	53.6
Bro Dysynni	487	41.3
Clynnog	774	60.7
Corris a Mawddwy	520	42.3
De Dolgellau	681	49.5
Deiniolen	1,142	61.8
Dolbenmaen	628	54.8
Dyffryn Ardudwy	527	36.6
Glaslyn	927	58.2
Gogledd Dolgellau	594	50.9
Gorllewin Tywyn	412	33.3
Harlech a Llanbedr	1,218	45.7
Llanberis	1,180	60.3
Llandderfel	812	60.1
Llanllyfni	1,157	61.7
Llanuwchllyn	796	77.0
Penrhyndeudraeth	1,269	65.5
Teigl	806	65.5
Trawsfynydd	932	67.8
Tre-garth and Mynydd Llandygai	1,175	56.9
Tryfan	941	63.7
Waunfawr	891	63.1
Y Bala	1,209	62.1

13a	To safeguard the quality and quantity of water resources	Percentage of Snowdonia's rivers that are classified as Very Good, good, or Fairly Good chemical and biological quality	NRW	2020/2021 According to data received by Natural Resources Wales based on the Round 3 dataset of the Water Framework Directive, 108 rivers were assessed in the National Park. This figure included rivers with catchment areas that overlap the boundaries of the Park, but which do not lie fully within the National Park. The information below details the assessments made on the rivers; Chemical: 101 rivers were classed as being of 'Good' quality 7 rivers failed to achieve a 'Good' status Ecological Status: 50 rivers were classed as being of 'Moderate' quality. 4 rivers were classed as being of 'Poor' quality. 2021/2022 According to data received by Natural Resources Wales based on the Round 3 dataset of the Water Framework Directive, 108 rivers were assessed in the National Park. This figure included rivers with catchment areas that overlap the boundaries of the Park, but which do not lie fully within the National Park. The information below details the assessments made on the rivers; Chemical: 105 rivers were classed as being of 'Good' quality 3 rivers failed to achieve a 'Good' status Ecological status: 6 fi rivers were classed as being of 'Good' quality 3 grivers were classed as being of 'Good' quality 3 grivers were classed as being of 'Good' quality 7 river was classified as 'Poor' quality.
				2022/2023 No new information.
13b	To safeguard the quality and quantity of water	Blue Flag and Green Coast Award beaches in Snowdonia	NRW / Keep Wales Tidy	2020/2021 No beaches within the Snowdonia National Park Area were Blue Flag beaches nor awarded the Green Coast Award during this monitoring period 2021/2022 No beaches within the Snowdonia National Park Area were Blue Flag beaches nor awarded the Green Coast Award
	water resources			No beaches within the Snowdonia National Park Area were Blue Flag beaches nor awarded the Green Coast Avduring this monitoring period

				2022/2023 No beaches within the Snowdonia National Park Area were Blue Flag beaches nor awarded the Green Coast Award during this monitoring period
13c	To safeguard the quality and quantity of water resources	Bathing and estuary water quality	NRW Dŵr Cymru	2020/2021 This data was received from NRW for bathing water (the data is based on figures for 2020) • Harlech - Excellent • Dyffryn (Llanenddwyn) - Excellent • Llandanwg - Excellent • Aberdyfi - Excellent 2021/2022 This data was received from NRW for bathing water (the data is based on figures for 2021) • Harlech - Excellent • Dyffryn (Llanenddwyn) - Excellent • Llandanwg - Excellent • Tal y Bont - Excellent • Aberdyfi - Excellent 2022/2023 This data was received from NRW for bathing water (the data is based on figures for 2022) • Harlech - Excellent • Dyffryn (Llanenddwyn) - Excellent • Dyffryn (Llanenddwyn) - Excellent • Tal y Bont - Excellent • Tal y Bont - Excellent • Aberdyfi - Excellent • Tal y Bont - Excellent • Tal y Bont - Excellent • Aberdyfi - Excellent • Aberdyfi - Excellent
			Jj u	

D	To safeguard the quality and quantity of water resources	Estimated household water consumption (litres per head per day)		COMPONENT Household Per Capita Consumption Measured Unmeasured	VALUE 165.83 134.44 187.41	Litres/head/day Litres/head/day Litres/head/day	
				2021/22 COMPONENT	VALUE	UNIT	
				COMPONENT	VALUE	UNIT	
				Household Per Capita Consumption	168.11	Litres/head/day	
				Measured	126.06	Litres/head/day	
				Unmeasured	198.62	Litres/head/day	
				2022/23			
				COMPONENT	VALUE	UNIT	
				Household Per Capita Consumption	a 152.35	Litres/head/day	
				Measured	109.72	Litres/head/day	
				Unmeasured	194.43	Litres/head/day	
14a	To promote mechanism	Number of sustainable waste management	management granted planning on in the National d their distance	2020/21 There have been no a	applications for s	sustainable waste management	facilities during this monitoring period.
	s for waste minimisatio n, increased	facilities granted planning permission in the National Park and their distance from settlements.		2021/22 There have been no application	ns for sustainab	ole waste management facilities	during this monitoring period.
	re-use and recycling.			2022/23 There have been no a	applications for s	sustainable waste management	facilities during this monitoring period.

14b	To promote mechanism s for waste minimisatio n, increased re-use and recycling.	Percentage of household and industrial/commercial waste recycling.	Stats Wales	Percentage of household waste re-used/re-cycled: Gwynedd – 35.7 Conwy – 38.7 Percentage of household waste composted: Gwynedd – 19.6 Conwy – 26.1 2021/22 Percentage of household waste re-used/re-cycled: Gwynedd – 35.3 Conwy – 38.1 Percentage of household waste composted: Gwynedd – 36.3 Conwy – 38.1 Percentage of household waste composted: Gwynedd – 16.7 Conwy – 25.4 2022/2023 The data for this year's percentage of household and industrial / commercial waste recycling in Gwynedd and Conwy will be updated in October 2023.
15	Improve the quantity and quality of publicly open space	Areas of open space lost to new development within the National Park.	SNPA	2020/2021 16 applications were permitted during 2020/2021 either intersecting or within areas of open space. Of these, only 1 was for new developments. This was for for the erection of a detached garage. 2021/22 4 applications were permitted during this monitoring period either intersecting or within areas designated as open space. None of these were for new developments

				2022/23 7 applications were permitted during this monitoring period either intersecting or within areas designated as open space. None of these were for new developments
16a	To provide housing to meet local need	Affordable dwellings completed as a percentage of all new housing completions	SNPA	2020/2021 50% of all completions within the National Park were affordable dwellings. During the AMR period there were 38 dwellings completed and 19 of these were affordable. 2021/2022 15% of all houses completed in the National Park were affordable houses. During the AMR period, 13 units were completed and 2 of these were affordable.
				2022/2023 48% of all houses completed in the National Park were affordable houses. During the AMR period, 23 units were completed and 11 of these were affordable.
16b	To provide housing to meet local need	House price to income affordability ratio	Land Registry and CACI	2020/2021 The details for the median annual income to median house price ratio, per Housing Market Assessment area, are listed below. (Median house prices are representative of houses sold within the NP boundaries of the HMA areas). The ratios are based on 2020 annual income, and as 2021 is not yet over, it focuses on 2020 housing prices. HMA 11 (Conwy Valley) – 6.1:1 HMA 10 (Ffestiniog & Porthmadog) – 5.4:1 HMA 9 (Machynlleth & Aberdyfi) - 8.2:1 HMA 8 (Bala, Dolgellau & Ardudwy) – 5.9:1 HMA 6 (Llandudno & Conwy) – 7.3:1 HMA 4 (Caernarfon) – 6.0:1 HMA 3 (Bangor) - 12.0:1 2021/2022 The details for the ratio of median annual income to median house price, by Housing Market Assessment area, are listed below. (Median house prices are representative of houses sold within the National Park boundaries of the HMA areas). The ratios are based on 2021 annual income, and as 2022 is not over yet, it focuses on 2021 house prices. HMA 11 (Dyffryn Conwy) – 6.1:1 HMA 10 (Ffestiniog & Porthmadog) – 8.4:1 HMA 9 (Machynlleth & Aberdyfi) - 9.9:1 HMA 8 (Bala, Dolgellau & Ardudwy) – 7:1

		 HMA 6 (Llandudno & Conwy) – 8.1:1 HMA 4 (Caernarfon) – 6.3:1 HMA 3 (Bangor) - 8:1 2022/2023 The details for the ratio of median annual income to median house price, by Housing Market Assessment area, are listed below. (<i>Median house prices are representative of houses sold within the National Park boundaries of the HMA areas</i>). The ratios are based on 2022 annual income, and as 2023 is not over yet, it focuses on 2023 house prices. In some HMA areas the number of properties sold is low and so it the figure may not give a true reflection of the situation. HMA 11 (Dyffryn Conwy) – 6.1:1 HMA 10 (Ffestiniog & Porthmadog) – 5.1:1 HMA 9 (Machynlleth & Aberdyfi) - 8.7:1 HMA 8 (Bala, Dolgellau & Ardudwy) – 6.9:1 HMA 6 (Llandudno & Conwy) – 4.6:1 *only 2 houses sold in this area HMA 4 (Caernarfon) – 10.1:1 * only 8 houses sold in this area HMA 3 (Bangor) - 11.5:1
		HMA 3 (Bangor) - 11.5:1
17a	To promote improved access to local services WIMD – Geographic Access to Service Deprivation Domain	2021/21 No new up to date information 2021/22 No new up to date information

and	2022/23
amenities	WIMD - Access to Services
for all	Gwynedd
	C.I.y.i.ou
	Aberdovey / Bryn-crug / Llanfihangel 148
	Abermaw 1 234
	Arllechwedd 205
	Bala 1295
	Bowydd and Rhiw 399
	Brithdir and Llanfachreth/Ganllwyd/Llanelltyd 62
	Corris/Mawddwy 13
	Deiniolen 170
	Dolbenmaen 92
	Dolgellau North 546
	Dolgellau South 1189
	Dyffryn Ardudwy 277
	Gerlan 438
	Harlech 237
	Llanbedr 142
	Llanberis 560
	Llandderfel & Llanuwchllyn 1 48
	Llandderfel & Llanuwchllyn 2 105
	Llangelynin 96
	Llanllyfni & Clynnog 100
	Penrhyndeudraeth 1 181
	Penrhyndeudraeth 2 909
	Porthmadog - Tremadog 144
	Talysarn 117
	Teigl 236
	Trawsfynydd 174
	Tregarth & Mynydd Llandygai 220
	Tywyn 1 395
	Waunfawr 246
	Conwy
	Betws-y-Coed 161
	Caerhun 122
	Capelulo 447
	Conwy 1 855
	Pandy 815
	Pant-yr-afon/Penmaenan 1 1267
	Trefriw 175
	Uwch Conwy 15

17b	To promote improved access to local services and amenities for all	Number of new community facilities granted planning permission per annum and their proximity to public transport facilities.	SNPA	 2020/2021 Between 2020/2021, there were 4 applications for new or improved community facilities in Local Service Centres, Local Service Settlements and Secondary Settlements. These were for a Listed Building consent found or alterations to Neuadd y Cyfnod, Bala, a change of use from a shop to a cafe for the Coed y Brenin visit Centre in Ganllwyd, change of use from a theatre to an exhibition space at the Snowdon Mountain Railway Static in Llanberis and the upgrading of public toilets in Llanuwchllyn. 2021/2022 There were 6 applications for new and improved community facilities during 2021/2022. There we applications for new or improved community facilities in Local Service Centres and Secondary Settlements. Or was for two new doors and an all-ability ramp at Penmachno community centre, two others for electric vehic charging points in Y Bala and Bontddu. Another was to install a bench in connection with the Authority's Dark S project. Another was to demolish and build a new building in Llanuwchllyn community centre. Finally, there was application for new windows in the Talsarnau community centre. 2022/2023 There were no applications for new community facilities during 2022/2023. 				g consent for Brenin visitor ailway Station 2. There were tlements. One electric vehicle rity's Dark Sky	
18a	To promote safe, healthy and sustainable communitie	Percentage of persons with long-term limiting illness in Snowdonia	WAG SNPA	2020/21 No new up to date information 2021/2022 There is no new up-to-date information health and well-being of the population, and this will					ition about the
	S			2022/2023					
				Disability	Eryr	i	Wales		
					number	%	number	%	
				Total: All usual residents	24,418	100.0	3,107,494	100.0	
				Disabled under the Equality Act	4,531	18.6	670,266	21.6	
				Disabled under the Equality Act: Day-to-day activities limited a lot	1,887	7.7	319,406	10.3	
				Disabled under the Equality Act: Day-to-day activities limited a little	2,644	10.8	350,860	11.3	
				Not disabled under the Equality Act	19,887	81.4	2,437,228	78.4	
				Not disabled under the Equality Act: Has long term physical or mental health condition but day-to-day activities are not limited Not disabled under the Equality Act: No long term physical or mental health conditions	1,615	6.6	206,540	6.6	
18b	To promote	Percentage of persons	Census	2020/21 No new up to date information					
	safe, healthy and sustainable communitie s	whose health was 'good' over the last 12 months in Snowdonia		2021/22 No new up to date information.					

			2022/2023 Cyfrifiad 2021				
			General health	Eryri		Wales	
				number	%	number	%
			Total: All usual residents	24,417	100.0	3,107,495	100.0
			Very good health	11,699	47.9	1,436,479	46.2
			Good health	8,234	33.7	1,005,485	32.4
			Fair health	3,266	13.4	449,655	14.5
			Bad health	957	3.9	164,102	5.3
			Very bad health	261	1.1	51,774	1.7
18c To promote safe, healthy and sustainable communitie s	WIMD – Health Deprivation Domain	WIMD	Aberdovey / Bryn-crug / Llanfihang Abermaw 1 1037 Arllechwedd 1428 Bala 1094 Bowydd and Rhiw 709 Brithdir and Llanfachreth/Ganllwyd/ Corris/Mawddwy 1502 Deiniolen 899 Dolbenmaen 1302 Dolgellau North 1347 Dolgellau South 1120 Dyffryn Ardudwy 1497		1567		

				Teigl 942 Trawsfynydd 1505 Tregarth & Mynydd Llandygai 1546 Tywyn 1 1233 Waunfawr 1525 Betws-y-Coed 1710 Caerhun 1673 Capelulo 1349 Conwy 1 881
				Pandy 1477 Pant-yr-afon/Penmaenan 1 1168 Trefriw 1369 Uwch Conwy 1721
19a	To promote and facilitate improved community involvement	WIMD – Geographical Access to Services Deprivation Domain	SNPA	Aberdovey / Bryn-crug / Llanfihangel 148 Abermaw 1 234 Arllechwedd 205 Bala 1295 Bowydd and Rhiw 399 Brithdir and Llanfachreth/Ganllwyd/Llanelltyd 62 Corris/Mawddwy 13 Deiniolen 170 Dolbenmaen 92 Dolgellau North 546 Dolgellau South 1189 Dyffryn Ardudwy 277 Gerlan 438 Harlech 237 Llanbedr 142 Llanberis 560 Llandderfel & Llanuwchllyn 1 48 Llandderfel & Llanuwchllyn 2 105 Llangelynin 96 Llanllyfni & Clynnog 100 Penrhyndeudraeth 1 181 Penrhyndeudraeth 2 909 Porthmadog - Tremadog 144 Talysam 117 Teigl 236 Trawsfynydd 174

19b	To promote and facilitate improved community involvement	Number of new community facilities granted planning permission in the National Park.	SNPA	Tregarth & Mynydd Llandygai 220 Tywyn 1 395 Waunfawr 246 Betws-y-Coed 181 Caerhun 122 Capelulo 447 Conwy 1 855 Pandy 815 Pant-yr-afon/Penmaenan 1 1267 Trefriw 175 Uwch Conwy 15 2020/2021 Between 2020/2021, there were 4 applications for new or improved community facilities in Local Service Centres, Local Service Settlements and Secondary Settlements. These were for a Listed Building consent for outdoor alterations to Neuadd y Cyfnod, Bala, a change of use from a shop to a cafe for the Coed y Brenin visitor centre in Ganllwyd, change of use from a theatre to an exhibition space at the Snowdon Mountain Railway Station in Llanberis and the upgrading of public toilets in Llanuwchllyn. 2021/2022 There were 6 applications for new and improved community facilities during 2021/2022. There were applications for new or improved community facilities in Local Service Centres and Secondary Settlements. One was for two new doors and an all-ability ramp at Penmachno community centre, two others for electric vehicle charging points in Y Bala and Bontddu. Another was to install a bench in connection with the Authority's Dark Sky project. Another was to demolish and build a new building in Llanuwchllyn community centre. Finally, there was an application for new windows in the Talsarmau community centre. 2022/2023 There was only one application for new or improvements to community facilities for 2022/2023. It was an application for improvements including the demolition of the existing stone toilet block and the installation of children's adventure playground equipment in a community centre in Capel Curig.
19c	To promote and facilitate improved	The distance of new community facilities granted planning	SNPA	2020/2021 There were 4 applications for new and improved community facilities during 2020/2021. There were applications for new or improved community facilities in Local Service Centres, Local Service Settlements and Secondary Settlements. One was for a Listed Building consent for outdoor alterations at Newydd y Cyfnod, Bala, located within

community involvement	permission from public transport services.	600 feet of a bus stop and 15 miles of a train station. An Coed y Brenin visitor centre in Ganllwyd, located within 10 was for change of use from a theatre to an exhibition spa located within 450 feet of a bus stop and 7.3 miles of Llanuwchllyn, located within 500 feet of a bus stop and 14	000 feet of ce at the S a train st	a bus stop and 9 Snowdon Mount ation. Lastly, th	9 miles of a train station. Another ain Railway Station in Llanberis, e upgrading of public toilets in			
		2021/22						
		Description of the Development	Distance to public transport Train					

Train Bus station Installation of two new doors and an all-ability ramp -Penmachno Community Centre 140m 23.7km Installation of an electric vehicle charging point, feeder pillar and related work - Bala 126m 0.28km Installation of 2 electric vehicle rapid charging points and 2 electrical cabinets, associated cables and ancillary work - Bontddu 95m 14.6km Installation of a bench in connection with the Authority's Dark Sky Project - Dolgellau 419m 5.6km Demolition of an existing building and construction of a new building on the same footprint - Llanuwchllyn

2022/2023

Community Centre

There was only one application for new or improvements to community facilities for 2022/2023. It was an application for improvements including the demolition of the existing stone toilet block and the installation of children's adventure playground equipment in a community centre in Capel Curig. This was located 100m from the nearest bus stop and 4.41km from the nearest train station.

104m

183m

5.5km

24.4km

New windows - Talsarnau Community Centre

20a ,b	Promote good transport links to support the local economy	Distance of new employment developments from public transport	SNPA	2022/ 2023 No new employment developments during the year							
		Distance the residents of Eryri travel to work	Census	2022/2023							
		Light haver to work		Distance travelled to work	Eryri W			Wales			
					number	%	number	%			
				Total: All usual residents aged 16 years and over in employment the week before the census	11,222	100.0	1,368,449	100.0			
				Less than 2km	1,124	10.0	158,919	11.6			
				2km to less than 5km	579	5.2	163,384	11.9			
				5km to less than 10km	794	7.1	174,625	12.8			
				10km to less than 20km	1,068	9.5	174,245	12.7			
				20km to less than 30km	769	6.9	75,403	5.5			
				30km to less than 40km	410	3.7	31,059	2.3			
				40km to less than 60km	468	4.2	22,351	1.6			
				60km and over	469	4.2	27,546	2.0			
				Works mainly from home	3,502	31.2	350,470	25.6			
				Works mainly at an offshore installation, in no fixed place, or outside the UK	2,039	18.2	190,447	13.9			

21a Assist in	Rates of economic	Census	Economic activity status	Eryri		Cymru	
,b creating local	activity in the National Park.			number	%	number	%
employmer	I dik.		Total: All usual residents aged 16 years and over	20,927	100.0	2,559,416	100.0
opportunitie			Economically active (excluding full-time students)	11,443	54.7	1,391,379	54.4
s and businesses			Economically active (excluding full-time students):In employment	11,006	52.6	1,327,745	51.9
linked to			Economically active (excluding full-time students):In employment:Employee	7,575	36.2	1,118,659	43.7
purposes o			Economically active (excluding full-time students): In employment: Employee: Part-time	2,439	11.7	302,900	11.8
the Nationa Park .			Economically active (excluding full-time students): In employment: Employee: Full-time	5,136	24.5	815,759	31.9
			Economically active (excluding full-time students):In employment:Self-employed with employees	518	2.5	37,733	1.5
			Economically active (excluding full-time students): In employment: Self-employed with employees: Part-time	101	0.5	7,837	0.3
			Economically active (excluding full-time students): In employment: Self-employed with employees: Full-time	417	2.0	29,896	1.2
			Economically active (excluding full-time students):In employment:Self-employed without employees	2,913	13.9	171,353	6.7
			Economically active (excluding full-time students): In employment: Self-employed without employees: Part-time				
			Economically active (excluding full-time students): In employment: Self-employed without employees:	1,060	5.1	65,335	2.6
			Full-time	1,853	8.9	106,018	4.1
			Economically active (excluding full-time students): Unemployed	437	2.1	63,634	2.5
			Economically active and a full-time student	272	1.3	55,969	2.2
			Economically active and a full-time student:In				
			employment Economically active and a full-time student:In	216	1.0	40,706	1.6
			employment:Employee	196	0.9	38,206	1.5
			Economically active and a full-time student: In			·	
			employment: Employee: Part-time Economically active and a full-time student: In	163	0.8	31,644	1.2
			employment: Employee: Full-time	33	0.2	6,562	0.3
			Economically active and a full-time student:In employment:Self-employed with employees	3	0.0	276	0.0

	1	[T =				1	
		Economically active and a full-time student: In					
		employment: Self-employed with employees: Part-					
		time	2	0.0	148	0.0	
		Economically active and a full-time student: In					
		employment: Self-employed with employees: Full-					
		l l time	1	0.0	128	0.0	
		Economically active and a full-time student:In					
		employment:Self-employed without employees	17	0.1	2,224	0.1	
		Economically active and a full-time student: In	.,	0	_,		
		employment: Self-employed without employees:					
		Part-time	8	0.0	1,702	0.1	
			0	0.0	1,702	0.1	
		Economically active and a full-time student: In					
		employment: Self-employed without employees:					
		Full-time	9	0.0	522	0.0	
		Economically active and a full-time student:					
		Unemployed	56	0.3	15,263	0.6	
		Francisco III de activa	0.040	44.0	4 440 000	40.5	
		Economically inactive	9,212	44.0	1,112,068	43.5	
		Economically inactive: Retired	6,525	31.2	631,659	24.7	
		Economically induite. Named	0,020	02	001,000		
		Economically inactive: Student	703	3.4	145,181	5.7	
		Economically inactive: Looking after home or					
		family	680	3.2	109,604	4.3	
		Economically inactive: Long-term sick or disabled	749	3.6	151,321	5.9	
		Facus and a lite in cash and Others		0.7	74.000	2.0	
		Economically inactive: Other	555	2.7	74,303	2.9	
Number of new	SNPA	2022/2023 No new employment developments	during 2022/2	2023.			
employment	-						
developments with							
collated data about							
location and type of							
employment.							

APPENDIX 2: SUPPLEMENTARY PLANNING GUIDANCE PROGRESS

SPG no.	Name	Progress
1	Sustainable Design in the National Parks of Wales	Adopted September 2011
2	Development Guidance	Adopted September 2011
3	Planning and the Welsh Language	Adopted June 2021
4	Affordable Housing	Adopted January 2020
5	Planning Obligations	Adopted March 2021
6	Nature Conservation and Biodiversity	Adopted April 2012
7	Landscapes and Seascapes of Eryri	Adopted July 2014
8	Visitor Accommodation	Adopted January 2020
9	Farm Diversification	Adopted October 2012
10	Renewable and Low Carbon Energy	Adopted November 2013
11	Annexe Accommodation	Adopted July 2014
12	Enabling Sustainable Development in the Welsh National Parks	Adopted May 2015
13	Landscape Sensitivity and Capacity Assessment	Adopted October 2016
14	Obtrusive lighting	Adopted October 2016
15	Telecommunications and Masts	Adopted September 2021
	Adverts and Signage	Being drafted
	Locally Distinct Sustainable Design	Being drafted
	The Historic Environment	Being drafted

APPENDIX 3: PROGRESS ON ALLOCATED HOUSING SITES

Allocations	Units	Monitoring Progress (pre-app discussions /
	Proposed	planning permission / completion)
Land behind the Red Lion, Y Bala (50% open market, 50% affordable housing to meet local need). Release of 30 units up to 2016 and, if built, the remaining 25 units from 2016 to 2022	55	Contact from landowner in 2021 confirmed the intention to sell the site to a developer. In 2023 it was confirmed that the ownership had not changed, and that phosphates were holding back the development. Comments have been received from Dwr Cymru that the capacity available at Bala Wastewater Treatment Works (WwTW) to accept further growth is limited and that a capital scheme for upgrading Bala WwTW is under consideration. The required infrastructure improvements could also be progressed by way of developer contributions made via a S106 Agreement. Formal preapplication enquiry submitted to the Authority (January 2019) outlining site layout and proposed plans.
Land at Cysgod y Coleg, Y Bala (100% affordable housing to meet local need)	10	30 units completed 2012-13. Planning permission granted in June 2020 for the construction of 9 affordable dwellings (3 two bedroomed bungalows and 6 two bed houses). The work was completed during 2022-23 and the units have been occupied.
Land adjacent to Pentre Uchaf, Dyffryn Ardudwy (100% affordable housing to meet local need)	10	The Rural Housing Enabler has undertaking a needs survey for Dyffryn Ardudwy. The landowner, Adra, submitted a pre-app during 2022-23. Constraints from flood zones and protected species may limited development of the site to 2-3 units. A need for units for large families has been identified.
Land adjacent to Capel Horeb, Dyffryn Ardudwy (50% open market, 50% affordable housing to meet local need)	5	Planning permission has been refused for two open market dwellings on the site as it did not comply with the ELDP affordable housing policy.
Former Primary School, Aberdyfi (100% affordable housing to meet local need).	6	Planning permission has been granted for 11 units on site which includes 4 flats. Work completed and the units are occupied.
Llanfrothen (100% affordable housing to meet local need)	6	This is a new allocation within the ELDP 2016-31. Adra foresee the site being completed by 2027/28. A housing needs survey has been undertaken by the Rural Housing Enabler. Additional costs relating to excavations and drainage have been identified. An application for 8 units was submitted in November 2022, including 2 units outside the allocated area. No decision has been released yet

Dolgellau (100% affordable housing to meet local need)	15	This is a new allocation within the ELDP 2016-31. The landowner, , foresee the site being completed by 2026/27 A housing needs survey has been undertaken by the Rural Housing Enabler. Additional costs relating to excavations and drainage have been identified.
Llanuwchllyn (100% affordable housing to meet local need)	7	Land in the ownership of Grwp Cynefin Housing Association. They foresee the site being completed by 2025/26. Discussions between Grŵp Cynefin and the Community are ongoing.
Land adjacent to Lawnt y Plas, Dinas Mawddy (100% affordable housing to meet local need)	6	This is a new allocation within the ELDP 2016-31. Site owned by Adra. They foresee the site being completed by 2030/31. Lack of water supply is an obstacle.
Trefriw, land next to Ty Capel Peniel (50% open market, 50% affordable housing to meet local need)	5	Owner stated an intention to develop within 5 years from the submission of the candidate site. No contact received from owner since 2016.
Dolwyddelan (100% affordable housing to meet local need)	6	This is a new allocation within the ELDP 2016- 31. Intention to develop site following internal consultations by owner, Natural Resources Wales.
Land adjacent to Penyrhwylfa, Harlech (67% open market, 33% affordable housing for local need)	24	This is a new allocation within the ELDP 2016-31 A housing needs survey has been undertaken by the Rural Housing Enabler. A planning application was submitted in March 2023 for 20 affordable units, there is no decision yet. Grŵp Cynefin intends to develop the site.
Llanegryn (50% open market, 50% affordable housing to meet local need)	8	Landowner has been in discussion with the Rural Housing Enabler who have completed a Housing Needs Survey for the community. Since then, they have indicated that there is no intention to develop in the coming years.
Land adjacent to Bryn Deiliog, Llanbedr, (100% to meet local need)	6	This is a new allocation within the ELDP 2016-31. The site is foreseen by the landowner, Adra, to be completed by 2028/29.
Land adjacent to Bro Prysor, Trawsfynydd, (100% to meet local need)	10	This is a new allocation within the ELDP 2016-31. The site is foreseen by the landowner, Adra, to be completed by 2029/30. A housing needs survey has been undertaken by the Rural Housing Enabler
Land adjacent to Maesteg, Pennal (100% affordable housing to meet local need)	5	This is a new allocation within the ELDP 2016-31. The site is foreseen by the landowner, Adra, to be completed by 2022/23. Rural Housing Enabler has completed a housing needs survey. A planning application was submitted during 2021/22 for 5 units; permission awaits the signing of a S.106 agreement.
Total	184	

APPENDIX 4: HOUSING TRAJECTORY

Requirement for a Housing Trajectory

1.1 In March 2020, Welsh Government published Edition 3 of the Development Plans Manual (DPM), which requires housing delivery to be assessed against the housing trajectory set out within the adopted LDP. The AMR must include two graphs, one from the adopted plan compared against a new updated graph prepared for the AMR. The Eryri LDP was adopted prior to DP Manual publication, therefore the delivery must be compared against the AAR: Average Annual Housing Requirement. The housing trajectory includes robust information on the timing and phasing of sites with planning permission and LDP allocations for the remaining years of the plan period

Housing Stakeholder Group

- 1.2 The DPM requires a Housing Stakeholder Group be established to ensure completion figures are recorded correctly and to consider the timing and phasing of allocated LDP sites and sites with planning permission in respect of anticipated annual delivery rates. The Group will also be involved in the preparation of a Housing Trajectory as an integral part of the preparation of any future Local Development Plan.
- 1.3 Membership of the group is a matter for each LPA to determine, but should ideally consist of relevant LPA departments, home builders, landowners, housing associations, statutory undertakers, infrastructure providers and other bodies as appropriate. The Authority fromedthea Group during the 2020/21 period; the members of which are as follows:
 - House Builders Federation;
 - Dŵr Cymru;
 - Natural Resources Wales;
 - Grŵp Cynefin;
 - Cartrefi Conwy;
 - Clwyd Alyn;
 - Tai Gogledd Cymru
 - Adra:
 - Rural Housing Enabler Service;
 - Cyngor Gwynedd Housing Authority,
 - Conwy County Borough Council Housing Authority.
- 1.4 Correspondence with the Group is undertaken via email correspondence. Two tables, consisting of the timing and phasing of allocated sites, and sites with planning permission for over 5 dwellings, are shared with the members for comment. No comments were received that resulted in a change to the tables produced by the Authority. The tables produced by the Authority were based on the best information available, including:
 - Actual completion numbers gathered from annual monitoring visits
 - Information submitted by the landowner when submitting the candidate site
 - The Authority contacted all landowners/developers of allocated and large sites to ask for input on the timing and phasing of the development of their site; responses were fed into the trajectory.

The Timing & Phasing of Allocations

			Time lag to construction start in months				Timing and Phasing of Allocations (2023-2031)									
			Time period	Time between	Time taken from planning			8	uliu i i	using	OI Allo	cation	3 (202	2031		Units
		Total	for pre-	submission of planning	consent to the discharge of											beyond
		Site	application	application and	relevant conditions to enable	Completio										the plan
Settlement Tier	Allocated Site Name	Capacity	discussion	determination	site construction		•	2024	2025	2026		2028	2029	2030		period
Local Service Centre	Land behind the Red Lion, Bala	55	1 month			0	0				30				25	
	Land adjacent to Pentre Uchaf, Dyffryn															
Secondary Settlement	Ardudwy	10	4 months			0	0		2			8				
Secondary Settlement	Land at Former Woolen Mill, Trefriw	5				0	0						5			
Secondary Settlement	Land adjacaent to Y Rhos Llanegryn	8				0	0							4	4	
Secondary Settlement	Land adjacent to Bryn Deiliog, Llanbedr	6				0	0						6			
				Planning application												
				submitted 15/9/2021.												
				Determination awaiting												
Secondary Settlement	Land adjacent to Maesteg, Pennal	5		S.106		0	0		5							
Service Settlement	Land adjacent Bro Prysor, Trawsfynydd	10				0	0							10		
	Land adjacent to Lawnt y Plas, Dinas															
Secondary Settlement	Mawddwy	6				0	0								6	
				Planning application												
				submitted 22/3/2023.												
Service Settlement	Land adjacent Penrhwylfa, Harlech	24	1 month	Awaiting determination.		0	0			24						
	Land adjacent to Capel Horeb, Dyffryn															
Secondary Settlement	Ardudwy	5	1 month	7 months		0	0			3	2					
Local Service Centre	Land behind Wenallt Uchaf, Dolgellau	15				0	0			15						
	Land adjacent to Rathbone Terrace,															
Secondary Settlement	Dolwyddelan	6				0	0								6	
				Planning application												
				submitted 3/11/2022.												
Secondary Settlement	Land adj Garreg Frech Llanfrothen	6		Awaiting determination.		0	0				6					
Local Service Centre	Land at Cysgod y Coleg, Bala	10	1 month	10 months	7 months	9	0									
Cocondon Cottlomo-+	Land adjacent to Maes y Pandy,															
Secondary Settlement	Llanuwchllyn	7				0	0			7						
Service Settlement	Former Primary School, Aberdyfi	11	1 month	6 months	11 months	11	0									

The Timing & Phasing of Sites with Planning Permission

			The timing and phasing of sites with planning permission (2023 -2031)									3 -2031)	
												Ì	Units
		Total											beyond
		Site	Complet		2023-	2024-	2025-	2026	2027-	2028-	2029	2030-	the plan
Settlement Tier	Site Name	Capacity	ions	U/C	2024	2025	2026	2027	2028	2029	2030	2031	period
	National Westminster Bank Buildings and												
Local Service Centre	land to rear, 44-46 High Street, Bala.	5	0	4	4	2							
Secondary													
Settlement	OS 465, Trian, Brithdir	5	4	0		1							
Service Settlement	Cae Main, Hwyfa'r Nant, Harlech	5	3	0		1	1						
	Former Tabernacl Chapel, High Street,												
Service Settlement	Harlech.	5	0	5		2		3					
Secondary													
Settlement	Tir ger Neuadd y Pentref, Rhydymain	5	2	0		1	1		1				
Secondary													
Settlement	O.S. Field No. 9687, Penybont, Talybont.	5	0	0		1	1	1	1	1			
Service Settlement	Parc Trawsafon, Betws y Coed	6	3	1		1	1	1					
Secondary													
Settlement	Land adjacent to village hall, Rhydymain	8	3	2	2				1	1	1		
Secondary													
Settlement	Land next to Roualeyn Nursery, Trefriw	8	0	0				4	4				
Service Settlement	Land at Maes y Waen, Penmachno	12	6	0						6			
Local Service Centre	Arran Buildings, Bala	13	10	3	1	1	1						
Secondary													
Settlement	Former Garage Site, Llan Ffestiniog	13	0	0							6	7	
Secondary													
Settlement	Land adj. Village School, Llanfachreth	13	0	0						7	6		
Secondary	-												
Settlement	Abbey Arms Hotel, Ffestiniog	14	6	0									8
Secondary													
Settlement	Pant yr Onnen, Llanfair	15	7	1				2	2	2	2		
Secondary	Land at the rear of Penrhiw, Llan												
Settlement	Ffestiniog	16	1	1	1	14							
Local Service Centre	Land at Maes Brith, Dolgellau.	17	5	1					3	3	3	3	
Service Settlement	OS 1266 Bryn Madog Trawsfynydd	18	4	0		3	3	2	3	3			
Service Settlement	Hillside, Aberdyfi	23	21	2			2						
Secondary	·												
Settlement	Land r/o Smithy Garage, Dyffryn Ardudwy	31	9	0		1	1			1	1	1	16
Local Service Centre	Fronallt (Coed y Bryn), Dolgellau	46	15	0			6	6	6	4	4	5	
Service Settlement	Ty Canol Estate, Harlech	73	69	0	1			1	1	1			
Local Service Centre	Uwch y Maes (Wenallt), Dolgellau	80	68	1	1				2	3	3	3	
Secondary	, , , , , , , , , , , , , , , , , , , ,												
Settlement	Land adj Craig y Nos, Maentwrog	15	12	2	1	1						1	
Local Service Centre	Llety'r Bugail, Dolgellau	5	0	1	1	2	2						

APPENDIX 5: Council Tax data per Community Council (July 2023)

Community/Town Council	Total number of domestic properties (incl. second homes).	Class. B (no tax premium)	Second Homes	Total	% of second homes	Self Catering Holiday Units	% combined second homes and holiday units as a percentage of all properties
ABER	120	0	6	6	5.0%	0	5.0%
ABERDYFI	851	16	264	280	32.9%	149	42.9%
ABERMAW	1341	3	151	154	11.5%	112	18.3%
ARTHOG	689	4		96	13.9%		
BALA	1028	1		23	2.2%	27	
BEDDGELERT	297	0		48	16.2%		
BETWS GARMON	131	0		14	10.7%		
BRITHDIR & LLANFRACHETH	414	0		53	12.8%		
BRYNCRUG	364	3		20	5.5%		
CORRIS	367	1		29	7.9%		
DOLGELLALL	645	3		55	8.5%		
DOLGELLAU	1459	4		81	5.6%		
DYFFRYN ARDUDWY	855	1	64	65	7.6%	62	
FFESTINIOG	2536	8		123	4.9%	111	8.8%
HARLECH	856	5		109	12.7%	63	
LLANBEDR	339	3		46	13.6%		
LLANBERIS	962	2		37	3.8%		
LLANDDEINIOLEN	2216	4		32	1.4%	43	3.3%
LLANDDERFEL	509	0	25	25	4.9%	35	11.0%
LLANDWROG	1108	1	16	17	1.5%	34	
LLANDYGAI	165	0	13	13	7.9%	23	19.1%
LLANEGRYN	278	1	33	34	12.2%	9	15.0%
LLANELLTYD	293	2	59	61	20.8%	21	26.1%
LLANFAIR	231	7	42	49	21.2%	37	32.1%
LLANFIHANGEL Y PENNANT	242	0	15	15	6.2%	20	13.4%
LLANFROTHEN	393	3	52	55	14.0%	9	15.9%
LLANGELYNIN	130	1	14	15	11.5%	25	25.8%
LLANGYWAIR	370	2	10	12	3.2%	7	5.0%
LLANLLECHID	1998	4		52	2.6%	7	2.9%
LLANLLYFNI	1353	4		22	1.6%	28	
LLANUWCHLYN	320	1	22	23	7.2%		
LLANYCIL	203	0		15	7.4%		
MAENTWROG	329	2			11.6%		
MAWDDWY	366	1	34	35	9.6%		
PENNAL	245	13		33	13.5%		
PENRHYNDEUDRAETH	983	13	33	34	3.5%		
TALSARNAU	343	4		52	15.2%	20	
	724	1	30	31	4.3%		1
TRAWSFYNYDD TYWYN	1955	60		209	10.7%		
WAUNFAWR	667	0		14	2.1%		
Y GANLLWYD	86	0		7	8.1%		
BETWS Y COED	273		29	29	10.6%		
BRO GARMON	325		32	32	9.8%		
BRO MACHNO	415		80		19.3%		
CAERHUN	660		46		7.0%		
CAPEL CURIG	116		14		12.1%		
DOLGARROG	210		4		9.8%		1
DOLWYDDELAN	274		29		7.0%		
HENRYD	356		18		1.9%		
LLANFAIRFECHAN	1,825		64		5.1%		
LLANRWST	1,587		30	30	6.7%		
PENMAENMAWR	2,267		84	84	3.5%		
TREFRIW	421		28	28	3.7%	17	10.3%
YSBYTY IFAN	95		8		1.9%	10	
CONWY	8,034		272		3.4%		